SINGLE SPECIES ACTION PLAN FOR THE ATLANTIC HUMPBACK DOLPHIN (Sousa teuszii)



Executive Summary

The Atlantic humpback dolphin (*Sousa teuszii*), or Cameroon dolphin, is listed on Appendices I and II of CMS and has been assessed as Critically Endangered (CR) on the IUCN Red List of Threatened Species. Multiple organisations have repeatedly expressed concern about this species, which is thought to number fewer than 3,000 individuals throughout its range on the Atlantic coast of Africa. Found only in shallow-water habitats between the Non-Self Governing Territory of Western Sahara in the north and Angola in the south, the species and its habitat are threatened by expanding fisheries, coastal construction, and habitat degradation throughout the 19 countries¹ within its range.

At its 12th Conference of Parties in 2017, the CMS adopted <u>Concerted Action 12.3</u>, highlighting the urgency of conservation action for this species. An extension of this Concerted Action, with a mandate to develop an Action Plan, was adopted at the 13th Conference of Parties in February 2020. The Concerted Action foresees the formulation of a feasible Action Plan for a five-year period.

The Action Plan includes background on the species' biology, ecology and conservation status as well as an assessment and ranking of known and suspected threats. This is followed by an inventory of relevant stakeholders, cultural and economic considerations, and an assessment of national as well as international laws and regulations that are already in place and can be used to improve protections.

The most urgent and severe threat is that of bycatch in the gillnet fisheries that are common throughout the species' range. Additional threats of direct hunting, coastal development and habitat degradation also require urgent action. Serious knowledge gaps in basic information including species' distribution, habitat requirements and relative abundance hinder the development and implementation of effective conservation management strategies. However, those responsible for management should not wait until all the knowledge gaps are filled before taking action to reduce known threats, as doing so will benefit many coastal species as well as *Sousa teuszii*. A multipronged approach is recommended to simultaneously address knowledge, resource, capacity, and legal gaps that hinder effective conservation of the species, while at the same time implementing and enforcing existing laws and regulations that can mitigate threats to the species.

Key recommended actions that can address multiple threats include:

- Field-based research to more accurately define the species' distribution and (relative) abundance, to ensure that conservation efforts are implemented where the species still persists. This research should include boat-based surveys with photo-identification, catch landing site surveys, sampling of habitat parameters, use of passive acoustic monitoring, and interview surveys in coastal communities. All field-based research should involve incountry scientists and promote capacity building in the region.
- The creation of national sighting and stranding networks through **outreach and collaboration with NGOs and focal points in coastal communities** who can be given the tools and resources necessary to collect valuable data and samples and contribute to better understanding of the species' distribution, habitat use, status and threats.
- Creation of tools and resources for government and industry stakeholders to better enable them to assess the potential impact of coastal activities and fisheries on *Sousa teuszii* and develop and implement effective management strategies.
- These management strategies can potentially include **improved enforcement of existing** regulatory mechanisms, improvement of laws and regulations that fall short of necessary

¹ The geographical designations employed in this document do not imply the expression of any opinion whatsoever on the part of the CMS Secretariat (or the United Nations Environment Programme) concerning the legal status of any country, territory, or area, or concerning the delimitation of its frontiers or boundaries.

protections, and the creation and effective management of protected areas that encompass critical habitat for *S. teuszii*.

• **Regional capacity-building for stakeholders**, ranging from coastal community members, to protected area staff, to range-country technicians, scientists and government agencies to promote exchange of knowledge and expertise and enable actors at all levels to engage in conservation management actions.

All of the recommended actions will be most effective if they are implemented through collaboration at multiple levels: 1) collaboration between stakeholders within each range country to maximise the effective use of resources and expertise and ensure that the results of research and awareness-raising activities can support the design and implementation of effective policy and management; and 2) regional collaboration between stakeholders in different *Sousa teuszii* range countries to ensure that knowledge and experience gained in one country can be used to most effectively implement conservation action in another, especially in countries where cross-border populations are suspected to occur (e.g. Congo-Gabon, Benin-Togo, Senegal-Gambia, and Guinea-Guinea-Bissau).

CONTE	NTS	
Executi	ve Summary	1
	iations	
1. Biolo	gical Assessment	5
1.1.	Taxonomy	5
1.2.	Distribution/range	6
1.3.	Migration patterns	7
1.4.	Population trends	8
	ats	9
2.1.	Fisheries bycatch	
2.2.	Utilisation of meat for bait, wild meat trade or food	
2.3.	Habitat loss and degradation	
2.4.	Prey depletion	
2.5.	Underwater noise	13
2.6.	Climate change	13
2.7.	Knowledge deficits	
2.8 Tł	nreat prioritisation / Risk Matrix	
3. Add	ditional Human Factors of Importance	
3.1. R	esource Gaps	
3.2.	Capacity Gaps	
3.3.	Traditional knowledge and customs	
3.4.	Socio-economic aspects	
4. Pol	icies and Legislation Relevant for Management	
4.1.	International conservation and legal status of the species	21
4.1.	1. IUCN status	21
4.1.	2. CITES Appendices	21
4.1.	3. CMS Appendices	21
4.2.	Relevant IGOs/RIEOs by Country	
4.3.	Relevant organizations operating in the area by country	
4.4.	National legislation relevant to the species	
4.5.	Relevance of US Marine Mammal Protection Act (MMPA) Import ruling	
5. Fra	mework for Action	
5.1.	Goal	
5.2.	Objectives, Actions and Results	
	ces	
	Detailed Recommended Actions	
	2: Overview of relevant national legislation by country	
	3 List of Stakeholders Engaged in Sousa teuszii Research or Conservation in	
Range (Countries	

Abbreviations

AHD: Atlantic humpback dolphin (Sousa teuszii)

CCAHD: Consortium for the Conservation of the Atlantic Humpback Dolphin

CMS: Convention on the Conservation of Migratory Species of Wild Animals IWC: International Whaling Commission

IUCN: International Union for the Conservation of Nature

IUCN CSG: IUCN Species Survival Commission Cetacean Specialist Group

1. Biological Assessment

1.1. Taxonomy

Kingdom: Animalia Phylum: Chordata Class: Mammalia Order: Cetartiodactyla (Cetacea) Family: Delphinidae Taxon Name: Sousa teuszii (Kükenthal, 1892) Common Name(s):

- *English:* Atlantic Humpback Dolphin, Atlantic Hump-backed Dolphin, Atlantic Humpbacked Dolphin, Cameroon Dolphin, Cameroon River Dolphin, Teusz's Dolphin
- *French:* Dauphin à bosse de l'Atlantique, Dauphin À Bosse De L'Atlantique, Dauphin Du Cameroun
- Spanish: Bufeo Africano, Delfín Blanco Africano, Delfín Jorobado Del Atlántico
- Portuguese: golfinho-corcunda-do-Atlântico




Figure 1: *Sousa teuszii* adult. Note the distinctive hump under the dorsal fin, from which the species' common name, Atlantic humpback dolphin, is derived. Illustration provided by Uko Gorter.

The species was first described by zoologist Willy Kükenthal, based on a specimen that was collected in the Man O'War Bay in Cameroon by Eduard Tëusz (Kükenthal, 1892). At the time it was described as Sotalia teuszii, as the genus name of Sousa was only adopted in the 1960s (Fraser and Purves, 1960; Fraser, 1966). The species holotype is held in the British Museum (catalogue number 1893.8.1.1). Mendez et al. (2013) and Jefferson and Rosenbaum (2014) provided thorough reviews of the species' taxonomy. Mendez et al. (2013) used genetic and morphological analyses to conclude that there is "strong and significant genetic and morphologic differentiation between S. teuszii and all other sampling units with no evidence of exchange or contact" between Sousa specimens from the west coast of Africa and sampled specimens from other populations of the genus Sousa in the Indian and Pacific oceans (Mendez et al. 2013). S. teuszii have wider skulls, shorter rostra ('beaks'), and an average of 30 teeth per row, compared with 33-37 for other Sousa species (Jefferson and Rosenbaum 2014, Jefferson and Van Waerebeek, 2004). The cold upwelling of the Benguela oceanographic system is believed to provide the habitat barrier that prevents exchange across the distribution gap between Sousa plumbea populations in South Africa and Sousa teuszii populations in the southernmost part of the species' range in Angola (Jefferson and Van Waerebeek 2004, Mendez et al. 2013). Although existing genetic and morphological evidence strongly supports the current classification of S. teuszii as a separate Sousa species and the entire genome of a S. teuszii specimen has been described (McGowen et al., 2020), the collection of additional genetic samples from throughout the range of S. teuszii has been identified as a priority by scientists working on the taxonomy and genetics of the species (CCAHD, 2020) to further elucidate the taxonomy and population structure of the species.

1.2. Distribution/range

Confirmed presence: Angola; Benin; Cameroon; Republic of Congo; Gabon; Gambia; Guinea; Guinea-Bissau; Mauritania; Nigeria; Senegal; Togo; Non-Self Governing Territory of Western Sahara².

Presence unknown in: Ghana, Sierra Leone, Liberia, Côte d'Ivoire, Equatorial Guinea, Democratic Republic of Congo

Atlantic humpback dolphins are confined to shallow water (<30m) habitats on the Atlantic coast of Africa, with their confirmed range extending discontinuously from the Non-Self Governing Territory of Western Sahara in the north to Angola in the south (Van Waerebeek et al., 2004; Weir and Collins, 2015; Collins et al., 2017)(see Figure 2). Sightings are currently confirmed in 13 of the potential 19 range countries within that region. While dedicated cetacean research with a focus on S. teuszii has been conducted in some of these range countries (e.g. Maigret, 1980; Van Waerebeek et al., 2003b; Weir, 2009; Collins et al., 2013; Weir, 2015; Leeney et al., 2016; Weir, 2016; Van Waerebeek et al., 2017; Bamy et al., 2021), in many countries evidence for the species' occurrence is limited to opportunistically collected records of sightings, strandings or bycatch. In Ghana, extensive surveys at fish landing sites have revealed records of substantial cetacean bycatch, but no records of S. teuszii (Ofori-Danson et al., 2003; Van Waerebeek et al., 2009; Debrah et al., 2010b). However, in the other five countries where the species' presence is unconfirmed, it is unknown whether the lack of records reflects a true absence or the lack of dedicated survey effort (e.g. Collins et al. 2017). The species does not occur in the shallow waters surrounding any of the offshore islands in the region, such as Sao Tome and Principe or Cape Verde (Weir and Collins, 2015). Recent work in Bioko (Equatorial Guinea) also failed to yield any sightings despite extensive search effort in inshore waters (WCS, unpublished data), likely because those areas are separated from the mainland by unsuitable deep-water habitat (Weir and Collins, 2015).

² Western Sahara is listed in the United Nations list of Non-Self-Governing Territories since 1963 under Article 73e of the Charter of the United Nations.

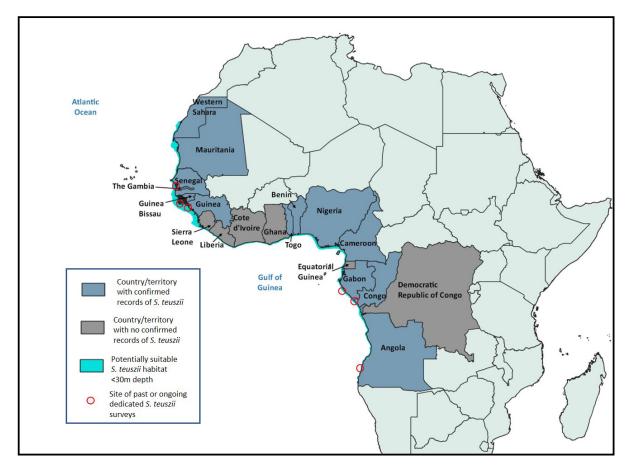


Figure 2: Sousa teuszii distribution. Note that the turquoise shading denotes all waters <30m deep within the possible range of the species, rather than habitat where sightings have been confirmed. Countries or territories shaded in blue are those where the species presence has been confirmed, either through anecdotal/opportunistically collected records of sightings, strandings or bycatch. Countries shaded in grey are countries within the species range where no confirmed records exist. Red circles indicate the locations where dedicated *S. teuszii* research has been conducted or is ongoing. It is not known whether the lack of confirmed records in grey-shaded countries reflects a true absence of *S. teuszii*, a lack of survey effort in suitable nearshore habitats, or both.

1.3. Migration patterns

Like most species within the genus, *S. teuszii*'s restricted nearshore/shallow water habitat make long range migrations of hundreds of kilometres unlikely (Jefferson and Curry, 2015). Furthermore, the species has not been studied enough to document any predictable seasonal migrations or routine movements from one habitat type to another. However, the species' continuous distribution across a range of Central and West African countries includes the documentation of likely cross-boundary movements between Gabon and the Republic of Congo (notably between the Mayumba and Conkouati- Douli National Parks) (Collins et al., 2014; Collins, 2015), and between Senegal and The Gambia, where researchers directly observed a *S. teuszii* group crossing from the Senegalese waters of the Saloum Delta into Gambian waters (Van Waerebeek et al., 2004; Weir, 2016). Documented observations of *S. teuszii* in the Tristao islands in the north of Guinea are also very close to the border with Guinea-Bissau, and trans-boundary movements are considered likely to occur (Bamy et al., 2021)

1.4. Population trends

Although there are no species-wide abundance estimates for *S. teuszii*, the IUCN Red List of Threatened Species considers the species to be in decline (Collins et al. 2017). Wherever the species has been studied, rough estimates of abundance are very low. This is partly due to the species' natural distribution, which is restricted to shallow coastal waters. Collins (2015) provided a review of all the studies that provide any insight into (relative) abundance of the species. This is adapted and updated in Table 1 below. Based on this review, Collins (2015) estimates that fewer than 3000 individuals are likely to remain throughout the species' range, of which half are likely to be breeding adults (following Taylor et al., 2007). Collins et al. (2017) note that ongoing mortality due to fisheries bycatch, direct hunting, and habitat loss and degradation throughout the species' range (see section 2 on threats below) is invariably resulting in further population declines (Collins et al. 2017).

Table 1. Summary of published information on abundance of *S. teuszii* in locations throughout the species' range. Adapted from Collins, 2015. Note that locations are presented from north to south.

Location/putative population (as revised in van Waerebeek et al. 2017)	Estimated population size	Source
Dakhla Bay, Non-Self Governing Territory of Western Sahara	"Miniscule"	Beaubrun (1990)
Banc d'Arguin, Mauritania	"Low tens" "Probably does not exceed 100	Van Waerebeek et al. (2004) Maigret (1980)
Banc u Arguin, Maunania	animals"	ů ()
	"Stock is apparently fairly small"	Van Waerebeek et al. (2004)
Saloum-Niumi, Senegal and The Gambia	"Low hundreds, maybe less"	Maigret (1980), Van Waerebeek et al. (2004), DPN (2014)
	Minimum of 103 distinct individuals photo-identified	Weir (2016)
"Guinea's stock": Guinea-Bissau	"Several hundred, maybe more until at least 1998"	Van Waerebeek et al. (2004)
	'Reasonably widespread'	Leeny et al. (2016)
	A more recent review of sightings records indicates that <i>S. teuszii</i> is still widely distributed in Guinea- Bissau (Leeney et al., 2016), but sightings appear to be declining in regularity (P. Campredon, IUCN country program for Guinea-Bissau, personal communication, 11 May 2015)	M : (0015)
'Guinea's stock': Guinea	Eight sightings in the Rio Nuñez Estuary, with a minimum of 47 distinct individuals photo- identified	Weir (2015)
	Group of a minimum of 40	Van Warebeek et al. (2017)
	individuals encountered in Tristao Islands in 2012.	
Тодо	Sightings of small groups reported from shore, near border with Benin.	Segniagbeto et al. (2014), iNauralist

Benin	A group of four individuals observed close to the coast	Zwart and Weir (2014)
Cameroon	'Abundance may be very low' The population was estimated at roughly 50 individuals, with 10- 15 individuals observed to the south of the Douala-Edea National Park, and 25-30 individuals observed on the borders of the Campo-Ma'an National Park. The species has also been observed in the Bakassi region, but no population estimates are available.	Ayissi et al (2014)
Gabon	'Low hundreds'	Collins et al. (2013)
Congo	'Low hundreds'	Collins et al. (2013)
Angola	A minimum of 10 individuals photo-identified in Flamingos	Weir (2009)

Efforts are underway to obtain more robust abundance estimates from two of the potentially most numerous populations. Surveys began in the Saloum Delta, Senegal in July 2021 and will continue in 2022 using methods suitable for yielding estimates of relative abundance (e.g. encounter rates) and the establishment of a photo-identification catalogue that can be used to generate mark-recapture abundance estimates over time (CCAHD, unpublished data). Similar surveys to document relative abundance and establish a photo-identification catalogue will commence in the Tristao Islands in Guinea in 2022 (CCAHD, unpublished data).

2. Threats

2.1. Fisheries bycatch

Bycatch in fishing gear, particularly artisanal gillnets, is thought to be the single most significant threat to coastal dolphin populations around the globe (Brownell et al. 2019). It is considered the most prevalent cause of mortality for S. teuszii throughout its range (Weir et al., 2021), which is concerning, as it is believed to be the driving force behind the extinction of the Yangtze River dolphin (Turvey et al., 2007) and the near-extinction of the Vaquita in the Gulf of California (Brownell Jr et al., 2019; Gulland et al., 2020). Gillnets are used in all 19 S. teuszii range countries (e.g. Ofori-Danson et al., 2003; Thiao et al., 2017) and are the fishing gear of choice for artisanal vessels that operate in estuaries and other shallow water habitats favoured by S. teuszii. They are often set in the late afternoon or evening and left to soak unattended overnight (authors' personal observations) so that when fishers haul in their nets in the morning any entangled dolphin will usually have died, although there are instances of animals having been released alive from gillnets and other gear. While gillnet fisheries are likely responsible for the highest levels of bycatch, S. teuszii bycatch has also been documented in octopus line (Notarbartolo di Sciara et al., 1998) and observations of the species feeding in the wake of trawlers off Guinea also raise concern for bycatch in trawl fisheries (Weir, 2015). Recently eight S. teuszii were entrapped and subsequently released live from a beach seine net in Gabon (CCAHD, 2022).

Fisheries bycatch of *S. teuszii* has been documented in almost every location where the species is known to occur, including the Non-Self Governing Territory of Western Sahara, Mauritania, Senegal, Guinea, Guinea-Bissau, Nigeria, Cameroon, and the Republic of the Congo (e.g. Notarbartolo di Sciara et al. 1998, Van Waerebeek et al., 2004; Collins et al., 2013; Van Waerebeek et al., 2017; Bamy et al., 2021). However, to date there are no robust or quantifiable estimates for *S. teuszii* bycatch anywhere in the species' range. Documentation of bycatch has been fragmented and largely limited to anecdotal reports, sporadic interview surveys, or intermittent inspections of

fish landing sites. Onboard observer programmes are almost impossible to implement in smallscale artisanal fisheries, which use small boats with little space on board for crew members, let alone observers (e.g. Agapito et al., 2019). Furthermore, these fisheries are highly dispersed and widespread in both densely populated and remote areas (Belhabib et al., 2015; Weir et al., 2021). Use of remote electronic monitoring (REM), while successful in some artisanal fisheries (e.g. Bartholomew et al., 2018), is probably still too costly for widespread use in *S. teuszii* range countries, where inconsistent cellular and internet coverage will likely prevent effective implementation. As such, systematic interview surveys using standardised questionnaires, coupled with robust methods to characterise and quantify the fisheries linked to bycatch (e.g. Metcalfe et al., 2016; Alfaro-Shigueto et al., 2018) are the methods most likely to yield data that can be used in bycatch risk assessments (Hines et al., 2020) and to identify 'hotspots' where bycatch mortality is likely to be impacting populations.

2.2. Utilisation of meat for bait, wild meat trade or food

The distinction between bycatch, retention of bycatch for food, bait, or commercial sale, and directed hunting for food, bait or commercial sale is often difficult to make in coastal communities with limited resources, precarious food security, and some awareness that dolphins are protected species. There are published records of the butchering and local consumption of *S. teuszii* and other cetaceans in the majority of countries within the *S. teuszii* range (see Fig. 3) (Murphy et al., 1997; Ofori-Danson et al., 2003; Van Waerebeek et al., 2003a; Van Waerebeek et al., 2004; Bamy et al., 2010; Debrah et al., 2010a; Segniagbeto and Van Waerebeek, 2010; Ayissi et al., 2014; Segniagbeto et al., 2014; Leeney et al., 2015; Van Waerebeek et al., 2017; Ingram et al., 2022). In some communities where consumption, use as bait or trade, may have originated from unintentional bycatch or stranding, targeted hunts may have followed using harpoon lances (Cadenat, 1956) or encircling nets (Collins, 2015) or other means (Ingram et al., 2022). Recent evidence suggests that these practices are ongoing, with evidence of flensed dolphin carcasses in the Tristao islands as recently as 2017 (Bamy et al. 2021) and a video of a coastal community in Nigeria celebrating the killing of a *S. teuszii* specimen circulating on social media as recently as October 2021 (BBC Pidgin English).



Figure 3: Young *Sousa teuszii* entangled in gillnet off the coast of the Republic of Congo (left) and another bycaught individual butchered in preparation for distribution among the local community (right). Photos courtesy of Tim Collins/WCS.

2.3. Habitat loss and degradation

While no formal assessment of the status of *S. teuszii* habitat has been undertaken, the threats presented in various review papers (Weir et al., 2011; Collins, 2015; Collins et al., 2017; CCAHD, 2020; Weir et al., 2021) highlight not only the ongoing expansion of coastal fishing efforts, but also port- and other coastal construction (e.g. PWC, 2018).

Port construction directly impacts *S. teuszii* habitat through dredging and the creation of barriers to longshore movements that are characteristic of the species within their narrow band of shallow-water habitat. Port and coastal construction also has indirect detrimental effects on *S. teuszii* habitat quality through increased vessel traffic, associated underwater noise, the risk of ship strikes and increased urbanisation (including increased fisheries) that typically accompany these projects. At least three <u>ports that have recently undergone or are undergoing expansion</u> are close to the locations of recent sightings of *S. teuszii*. These include Badagry (Nigeria), which is close to where <u>recent sightings</u> of *S. teuszii* have been made near Lagos (CCAHD unpublished data), <u>Kamsar</u> <u>Port</u> (Guinea) within the Río Nuñez Estuary (Weir, 2015), and the deep-sea port of <u>Kribi</u> (Cameroon) (Van Waerebeek et al. 2017).

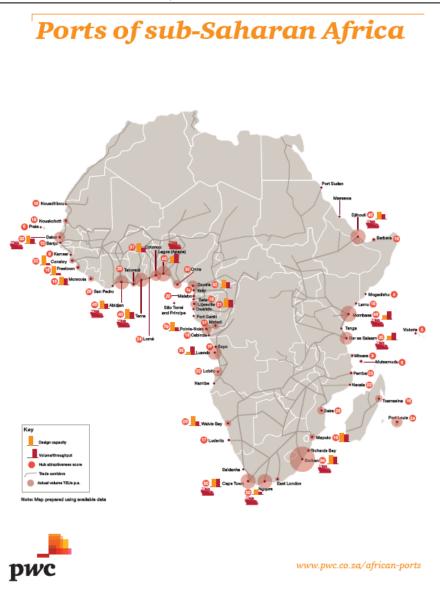


Figure 4: A map featured in the <u>2018 Price Waterhouse Cooper review</u> of existing port facilities and the potential for expansion throughout sub-Saharan Africa. Notice the concentration of facilities in *S. teuszii* range countries.

In addition to coastal construction for ports and other facilities, such as liquified natural gas plants, a number of other human activities can negatively affect nearshore, estuarine, or other shallow-water *S. teuszii* habitats. These can include dredging or sand mining that alter the benthic habitat and increase turbidity, the cutting of mangroves for firewood or construction, and alteration or pollution of water flows into *S. teuszii* habitat through damming of rivers, deforestation, agriculture or mining (Weir et al. 2021). Oil spills present a clear and present danger in many *S. teuszii* range countries, particularly Nigeria, where oil and gas production and transportation form an important part of the national economy. Increased levels of water-borne pollutants, particularly organochlorines, DDT and heavy metals (e.g. Chromium) have been associated with dolphin calf mortality (Wells et al., 2005; Guo et al., 2021) as well as increased suspected susceptibility to infectious disease and reduced reproductive fitness (Parsons, 2004; Van Bressem et al., 2009).

According to the World Database of Protected Areas. WDPA (https://www.protectedplanet.net/en/thematic-areas/wdpa), marine protected areas within the S. teuszii range are few (see Figure 5) and none have been designated specifically for the purpose of conserving S. teuszii. Although some S. teuszii populations are known to occur in protected areas (e.g. the Bank D'Arguin National Park in Mauritania, the Delta Saloum National Park, Sangomar Marine Protected Area and four adjacent marine protected areas in Senegal, various MPAs in Gabon, and Conkouati-Douli National Park in Republic of the Congo), the limited current network of MPAs in the region is unlikely to provide adequate protection to the species. Furthermore, protected areas are only effective if those responsible for managing them have adequate capacity and resources to monitor and enforce regulations that prevent harmful activities.

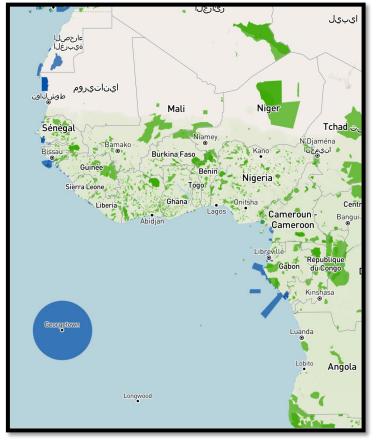


Figure 5: Marine (blue) and terrestrial/coastal (green) protected areas within the *S. teuszii* range (downloaded from the World Database of Protected Areas, WDPA <u>https://www.protectedplanet.net/en/thematic-areas/wdpa</u>). Note the relative paucity of protected areas within the species' range.

2.4. Prey depletion

There is only limited information available on the diet of S. teuszii, and as such, it is difficult to accurately determine to what extent species that are important for S. teuszii may be in decline due to overfishing, habitat degradation/alteration or other factors. However, one species known to be prey for S. teuszii, mullet (Mugil spp.) (Cadenat, 1956; Weir, 2016), is also a frequent target of coastal beach seine and gillnet fisheries in the region (Cardiec et al., 2020; Nemba et al., 2020). There are concerns throughout the region that overfishing is leading to a significant decrease in fish biomass, with one study documenting a 50% decline in fish biomass in the Gulf of Guinea between 1977 and 1990 (Brashares et al., 2004), and another documenting a 13-fold decrease in fish biomass in West African waters between 1960 and 2000 (Christensen et al., 2004). Conversely, total artisanal fisheries effort increased 10-fold between 1950 and 2010, whilst industrial fisheries declined, strongly suggesting that fisheries are stressed (Belhabib et al. 2018). Illegal, unreported and unregulated (IUU) fishing by regional and foreign fleets is also well documented along the Atlantic coast of Africa, even in marine protected areas in Gabon and Congo (Collins, 2015; Metcalfe et al., 2022). Brashares et al. (2004) and Ingram et al. (In press) link decreasing fish stocks to an increased demand for 'bushmeat', which could increase the demand for dolphin meat as well as more traditional hunting of terrestrial species.

2.5. Underwater noise

Dolphins rely on echolocation to navigate and find food, and are known to vocalise frequently to maintain social contact (e.g. Herzing, 2014). As such, underwater noise associated with coastal construction (drilling, pile-driving, etc.) and vessel traffic (ranging from small boats with outboard engines to large cargo ships) can interfere with feeding strategies and social cohesion of dolphin groups, and in extreme cases it can cause hearing loss and damage as well as displacement from important habitats (e.g. Weilgart, 2017; Erbe et al., 2019). It is also likely to have adverse effects for prey species (e.g. Weilgart, 2017; Erbe et al., 2019). Seismic surveys for oil and gas are also known to impact cetaceans, potentially displacing them from habitats (CMS, 2017a; Kavanagh et al., 2019). Seismic surveys have been conducted in some shallow-water habitats in *S. teuszii* range countries, where noise may have propagated into areas used by *Sousa teuszii* with unknown impacts in light of their restricted habitat requirements (e.g. Forney et al., 2017).

2.6. Climate change

Habitat parameters preferred by *S. teuszii* have not been well documented beyond the requirement for shallow water (<30m), and areas with mean annual sea surface temperatures above 15°C (Weir and Collins, 2015; Collins et al., 2017), although there is likely a wide range in water quality parameters given the extensive latitudinal range of the species. *Sousa chinensis* populations have demonstrated preferences for temperatures between 28° and 31°C, turbidity ranging from 0 - 29 NTU, and salinity ranging from 22-35 PSU, with tidal and seasonal influences on distribution (e.g. Minton et al., 2016; Liu et al., 2021). It is likely that *S. teuszii* are influenced by similar parameters, all of which could be affected by climate change. Changes in water temperature, salinity or turbidity could also affect *S. teuszii* prey, and/or intensify conflicts between humans and dolphins competing for increasingly limited resources. Ocean warming could also lead to the expansion of warm shallow water habitats with associated latitudinal extension of dolphin ranges, leading to a potential overlap with *Sousa plumbea* populations with unknown consequences for competition and hybridisation (Weir et al. 2021).

2.7. Knowledge deficits

Only three *S. teuszii* populations have been studied in the field using photo-identification methods suitable to assess numbers, site fidelity and movements (Weir, 2009; Weir, 2015, 2016). Other studies have focussed on establishing the species occurrence, as well as identifying threats, including bycatch and direct hunting. The latter have been accomplished by monitoring fish landing sites and interviewing fishers (e.g. Ofori-Danson et al., 2003; Bamy et al., 2010; Debrah et al., 2010b; Uwagbae and Van Waerebeek, 2010; Ayissi et al., 2014; Segniagbeto et al., 2014; Leeney et al., 2016; Van Waerebeek et al., 2017). However, these studies do not cover all potential *S. teuszii* range countries, and some are now more than a decade old. In 2020, the Consortium for the Conservation of the Atlantic Humpback Dolphin (CCAHD) undertook a systematic review of knowledge gaps that were hindering effective conservation of the species across its range, and produced the following list, which is not presented in order of priority (Adapted from CCAHD, 2020):

- Information on the species' spatial and temporal distribution (presence/absence and relative abundance). The lack of systematic (effort-related) data on when and where the species occurs is a significant hindrance to identifying the areas where conservation efforts and/or threat mitigation are most needed. Existing datasets are limited to relatively small study sites or short temporal timeframes (see section 1.2 above). This information is crucial to be able to identify and protect the habitat that is most important to *S. teuszii*.
- Information on relative or absolute abundance and/or population trends. Currently only the most rudimentary estimates of population sizes are available for most areas (e.g. Collins, 2015), and only three studies have provided minimum population size estimates based on the minimum number of individuals that were photo-identified (Weir, 2009; Weir, 2015, 2016). No data are available on trends in abundance over time. While the methods to generate absolute abundance estimates (true population numbers) require repeated surveys, often over a number of years, information on relative abundance (e.g. encounter rates under comparable search effort across seasons or between study sites) can help to reveal hotspots where research and conservation efforts could be focused.
- Quantitative data on the causes of population decline. Although bycatch in coastal, small-scale gillnet fisheries is strongly suspected to be the most significant cause of mortality for the species throughout its range, robust data on small scale fishing activity, spatial/temporal overlap of fishing effort with *S. teuszii*, and bycatch records, is lacking to support that assumption in most countries. There is a similar lack of quantitative or geospatially mapped data on hunting, and coastal development, including port construction and activities that generate water-borne pollution. These data are needed urgently to underpin the targeted design of mitigation actions, and support outreach and education work focused on policy and practice to reduce threats.
- Effective strategies for monitoring and mitigating bycatch in small-scale coastal fisheries. Although bycatch in small scale fisheries is reasonably assumed to be the most significant cause of population declines throughout the species' range, the scientific community and fisheries managers recognise that there are currently very few truly effective methods available to monitor and reduce bycatch, particularly in small-scale artisanal gillnet fisheries (e.g. Brownell et al. 2019; FAO, 2021). Fishing communities and fisheries/conservation managers throughout the *S. teuszii* range need tools that can reduce bycatch without threatening important sources of food security and income for coastal communities. These tools may involve fishing gear modifications, implementation of time-area restrictions to certain types of fishing or gear, economic incentives, or a combination of strategies that need to be tested for their effectiveness in the context of the fisheries that overlap with *S. teuszii* habitat.
- Information on site fidelity, population connectivity and movements within and between study populations (including estimates of genetic diversity and health across and within populations). It is currently unclear whether the 'populations'

identified in different geographic regions (e.g. van Waerebeek et al 2004; 2017) are isolated, or whether some mixing occurs between different regions. Clarifying the amount of connectivity between *S. teuszii* populations in different regions is important to be able to design and implement appropriate conservation actions and maintain genetic diversity.

- Information on life history and reproductive parameters. Understanding social structure, and particularly reproductive parameters is crucial to understanding the species' conservation needs. Reproductive parameters (e.g. frequency of calving and the age at which animals start to reproduce) are used to calculate population trends and possible trajectories.
- Data on common diseases and/or contaminant exposure. Currently there is no information on the diseases or contaminants that may affect *S. teuszii*. These factors are considered likely to play a significant role in population declines of other cetacean species and can be an indicator of the health and integrity of their marine coastal habitats.
- **Data on diet and prey**. Apart from some opportunistic observations of prey captures and stomach content analyses, the species' dietary habits and prey preferences remain poorly understood. Understanding the relationships between *S. teuszii* populations and their prey will yield insights into overlaps with fisheries and/or identify habitats where preferred prey has been documented through fisheries statistics, but dolphins have not yet been documented.
- Information on potential developments and environmental conditions in *S. teuszii* habitat. Coastal development projects, including exploration and extraction of oil and gas, and terrestrial activities that affect waterways that enter *S. teuszii* estuarine and shallow-water habitats are increasing at an exponential rate in many, if not all, of the 19 countries within the *S. teuszii* range (e.g. PWC, 2018; Croitoru et al., 2019; Adeola et al., 2022). The lack of quantitative data on the environmental factors that comprise optimal habitats for the species, together with the lack of a cohesive inventory of the current and planned human activities that can impact these habitats, are preventing a robust assessment of risks to the species and the measures required to mitigate these risks.
- Information on vital physiological statistics (respiratory rates, heart rates, etc.) under natural circumstances, and in response to boats, nets, capture or external stimuli. In the case of catastrophic population decline, it may become necessary to consider a range of Integrated Conservation Planning options (as <u>defined by IUCN</u>) to protect (a portion of) the last remaining individuals of a species (Taylor et al., 2020). These options could include heightened protection for smaller manageable portions of natural habitat, as well as more drastic translocation efforts to protected habitats. In that scenario, it would be necessary to have data on the species' normal physiological statistics, as well as on their responses to vessels, capture and handling, prior to their population sizes becoming so small that attempting to collect those data is considered unacceptably risky to the future of the species (Rojas-Bracho et al., 2019; Taylor et al., 2020).

2.8 Threat prioritisation / Risk Matrix

The main categories of threats and their severity are summarised in Table 2 below. This risk matrix is colour-coded to indicate the most severe and urgent threats in red, followed by those that are mildly less severe in orange.

Table 2: Risk matrix of threats to *S. teuszii*, based on the severity of each threat and the likelihood that it is present/pervasive in the species' habitats.

Likelihood	Consequences					
	Not Significant	Minor	Moderate	Major	Catastrophic	
Almost Certain				Habitat loss and degradation, including oil spills, coastal construction, etc. Data deficits Resource and capacity deficits	Fisheries bycatch	
Likely			Prey depletion Underwater noise	Utilisation of meat for bait, wildmeat trade, or food		
Possible				Climate change		
Unlikely						
Rare/unknown						

3. Additional Human Factors of Importance

3.1. Resource Gaps

Many of the data gaps identified by the CCAHD had also been highlighted by previous *S. teuszii* research and conservation initiatives (Van Waerebeek et al., 2004; Weir et al., 2011; CMS, 2012; Collins, 2015). One of the main reasons it has been difficult to make progress on addressing knowledge gaps is the lack of resources available in *S. teuszii* range countries to conduct research and mobilise stakeholders to assist in data collection. These resource gaps include the following (adapted from CCAHD, 2020):

- **Institutional Commitment**: Many government actors responsible for the management of wildlife, habitats, and coastal or marine development are unaware of *S. teuszii* and the species' conservation needs. Those that are aware may not be prioritising conservation measures that are required to reduce bycatch and other threats to the species. There is an urgent need for greater commitment from government stakeholders to create, monitor, and enforce effective conservation measures.
- **Funding**: Conservation-based research conducted under the auspices of CMS in the early 2000s (Van Waerebeek et al., 2003c; CMS, 2012) identified a number of the priority conservation needs for *S. teuszii*, and repeated recommendations have since been made by CMS (CMS, 2017b), IUCN (Taylor et al., 2020) and IWC (IWC, 2003, 2011b, 2020). To date, a lack of funding has been the greatest barrier to implementing the many recommendations that have been made over the years, including data collection, stakeholder meetings, and mitigation work.

- **Communication materials**: Many stakeholders relevant to marine and coastal conservation efforts are unaware that *S. teuszii* exists, much less that it is a Critically Endangered species that is impacted by fishing, costal development, and many of the human activities under their purview. There is an urgent need for a range of communication materials to raise awareness with different stakeholders ranging from coastal (fishing) communication channels (e.g. TV/radio/internet/mobile app/social media) should be evaluated (depending on country-specific circumstances) to disseminate content/knowledge within the local population.
- **Multilingual manuals and guidelines and support networks for data collectors**. While various stranding response, necropsy, cetacean survey and conservation planning manuals are available in French, English, Portuguese and Spanish, they are frequently overwhelming to inexperienced personnel in both length and content. Consequently, it can be difficult for local practitioners on the ground to choose the right tools and extract the practical information that they need, particularly if they have to make rapid decisions in response to a stranding, sighting or other data collection opportunities. There is a need for easily accessible, clearly illustrated, step-by-step guidelines, manuals and data collection forms, produced in the three main range state languages. Additionally, it would be beneficial to have the means to provide real-time advice and support to data collectors and/or stranding responders.

3.2. Capacity Gaps

Addressing knowledge gaps and implementing effective conservation strategies requires capacity at many different levels: fishers and coastal communities who share habitat and resources with the dolphins are well placed to share their traditional knowledge and to collect data on sightings, strandings, and bycatch events. The growing number of environment-focused non-governmental organisations (NGOs) in *S. teuszii* range states, as well as government agencies and industries, also have important roles to play but may lack the necessary motivation, knowledge, experience and tools to engage. The following are a list of capacity gaps that need to be addressed in order to engage in effective *S. teuszii* conservation (adapted from CCAHD, 2020 and CMS, 2012).

- Lack of effective reporting networks for sightings, bycatch or stranding events, and individuals or organisations who could coordinate national or state/province-level sighting and reporting schemes. Increased reports of sightings and strandings would help to fill data gaps on the species' distribution, life history and causes of death (in the case of strandings). These networks require focal points with the tools and understanding to collect/solicit, collate and share data. Networks can be coordinated by NGOs or government agencies, who will need training and effective tools, ranging from templates for databases to compile sighting and stranding records, to stranding response kits that will allow trained individuals to collect data and samples from carcasses.
- S. teuszii conservation Lack of awareness of status, threats and management/mitigation options among government agencies / managers responsible for marine / coastal conservation. Government agencies may not be aware of the distribution or conservation status of S. teuszii in their countries, and therefore may not specifically consider the species when approving coastal development plans, creating and maintaining protected areas, designing fisheries policy, or conducting any other kind of coastal zone management activities. They may unintentionally allow activities to occur that are detrimental to the species' continued survival and contravene existing protective legislation. They are also likely to be unaware of the potential mitigation measures that could be implemented to reduce or offset the impacts of coastal activities. or to initiate or support any research or conservation efforts for the species.
- Need for more trained and supported scientists in *S. teuszii* range states with experience in different elements of *S. teuszii* conservation-based research,

including photo-identification, sample collection, etc. While there are a number of experienced marine and coastal researchers in the region, many with some experience in cetacean survey methodology, traditionally more emphasis has been placed on turtle research and monitoring in the region than cetacean research. There is a need for more range country scientists specialised in cetacean-specific survey methodology who can collaborate with relevant government agencies to effectively and sustainably monitor populations over time and ensure long-term protection and management. Capacity building should include all aspects of safety associated with boat-based/marine research, including where necessary, boat safety and (self-) rescue skills. For this reason, mentorship, exchange, and training programmes to support scientists in range countries should be a high priority.

• Need for increased capacity for coastal and marine protected area staff to contribute to scientific understanding of *S. teuszii*. Where *S. teuszii* populations occur within coastal or marine protected areas, rangers and park managers should be trained in data collection methods, including the documentation and collection of samples from strandings and reliable sightings data. Depending on available resources, sightings data could also be accompanied by effort (e.g. logging of tracks on surveillance missions), and environmental data.

3.3. Traditional knowledge and customs

Coastal communities' perceptions, beliefs and uses of *S. teuszii* have not been systematically evaluated, but a number of publications have included references to the results of interview surveys, which reveal a range of traditions, from direct hunting and capture, to reverence and protection. Segniagbeto et al. (2014) report that the Ewe people in Togo and Benin have a tradition of venerating aquatic mammals, which prevents hunting in some areas. Similarly, the Myèné communities in Gabon regard dolphins as protected 'totems' as part of their traditional animist beliefs (Kema Kema, pers comm). Fishers in Cameroon, SW Nigeria, and the Niger Delta regard dolphins as 'friends' of sailors, who might rescue victims of capsized or sinking vessels at sea (Eniang and Kamla, pers. comm). Some fishing communities in Gabon also associate the presence of dolphins with the presence of Crevalle Jacks (*Caranx hippos*), and the onset of a productive fishing season. These positive beliefs and perceptions may be useful in garnering local support for the creation of protected areas, no take zones, or other management measures intended to protect dolphin populations (see recommended actions below).

Much more common in the literature, however, are accounts of traditions of hunting, human consumption and use of dolphins as bait for other fisheries. These accounts include the consumption of accidentally caught dolphins in Nigeria (Van Waerebeek et al 2017, Eniang, pers. comm.), including the use of dolphin heads in pepper soup to confer wisdom on the consumer and the consumption of the dolphin bladder to confer a good singing voice on the consumer (Eniang, pers. comm.), the consumption of bycaught dolphins by West African foreign fishers in Gabon (Kema Kema pers. comm.) and Cameroon (Ayissi et al., 2014), the smoking/curing and consumption of *S. teuszii* meat in Conkouati, Congo (Collins et al., 2019) and the use of dolphin meat as bait in shark fisheries in Mayumba, Gabon (Collins et al., 2019). There are also records of dolphin wildmeat consumption in Angola (Collins et al 2019), Mauritania (Van Waerebeek et al., 2003a) and Senegal (Van Waerebeek et al. 2003b; Keith-Diagne and Mullié, unpublished data). While there is some reported direct hunting of dolphins by foreign fishers in Cameroon, other interviewed fishing communities in the same region report an aversion to dolphin meat which they perceive as being too fatty (Kamla, pers. comm.).

3.4. Socio-economic aspects

Twelve of the 19 *S. teuszii* range countries are classified as 'low' on the Human Development Index (HDI) (see <u>https://hdr.undp.org/en/content/human-development-index-hdi</u>). Only one country

(Gabon) falls into the 'high' category, while the remaining five are classified as 'medium'. The coastal populations in these mainly low-income countries rely heavily on artisanal fishing in near shore shallow waters where interactions with *S. teuszii* are most likely to occur. Demand for fisheries products is increasing with the population growth in these countries, as well as with increasing imports to Asia and Europe and illegal, unreported, and unregulated (IUU) fishing (Daniels et al., 2016; Link et al., 2020). This growing demand is leading to an intensification of the fishing effort and hence a greater likelihood of *S. teuszii* bycatch where its range overlaps with fisheries. In some areas, when accidental capture occurs, local fishers do not release the animal because they perceive the capture as a gift of God to compensate for their low monthly income.

Many of these small-scale coastal fisheries are unregulated and catches are unreported, thus falling into the IUU fishing category. Some countries in Africa, including Cameroon, have received a warning "yellow card" from the European Commission of the European Union for the poor fishery governance that resulted in documented IUU fishing scandals (see for example https://ec.europa.eu/commission/presscorner/detail/en/ip_21_621). The bycatch risk posed by small scale artisanal fisheries may be exacerbated by foreign industrial fisheries operating in the area. In Cameroon, artisanal fishers frequently report that industrial fishing trawlers trespass their authorized zone to fish within the 3nm zone reserved for artisanal fishing; such situations not only create conflicts between industrial and artisanal fishing but also increase the risk of accidental capture of *S. teuszii*. Unfortunately, data on accidental capture by fishing trawlers is scant, if not absent, because of the insufficient surveillance of fishing vessels and the lack of observers on board to document such incidents.

In Cameroon, the marketing of cetacean wild meat is still embryonic if not absent (Ayissi et al. 2011), unlike in Ghana where the market has developed very quickly in few years (Debrah et al., 2010a).

Humpback dolphin meat can be marketed in fresh, smoked or salted forms as highlighted by Collins in 2012 and Van Waerebeek et al. (2017). The unit price for the sale of this meat varies according to the country as mentioned in the table below.

Table 3: Evidence for commercial trade in *S. teuszii* or other dolphin meat in *S. teuszii* range countries.

Country	Local communitie s	Main activities	Destinatio n	Quantity sold	Cost per unit if it was sold (USD/kg)	Source
Nigeria	Brass Island	Shark hunting	Dolphin used as bait to catch sharks	Undetermine d	300-375	Van Waerebeek et al., 2017
Nigeria	Bonny Island	Multifilamen t artisanal drift net longline fishing, target species Shark, Sail fish and Tuna	Wild meat	3 fishermen, captured 99 dolphins, The weight ranges from (55 - 332kg) recorded from January 2017 to 2018	6kg sold 2,400 naira (\$5.5)	Obienu, J., 2018, 2020
Cameroo n	Local community of the south coast	fishing	wild meat	Undetermine d	0.17-0.83	Ayissi et al. 2011
The Gambia	Gunjur	fishing	wild meat sold	Undetermine d	0.13-0.20	Van Waerebeek et al., 2003
The Gambia	Sanyang	fishing	wild meat sold	1 individual	6.70	Van Waerebeek et al., 2003
Gabon	Expatriate (Togolese and Beninois) fishers in Gabon	Fishing	wild meat sold	Undetermine d	Undetermine d	Kema Kema, unpublishe d interview results
Gabon	Local communities from Mayumba (no Gabonese)	Shark hunting and fishing	Dolphin used as bait in shark fisheries	Undetermine d	Undetermine d	Collins et al., 2019
Republic of Congo	Local communities from Conkouati - Douli- National Park	Fishing	wild meat sold smoked or salted	Undetermine d	Undetermine d	Collins, 2012

4. Policies and Legislation Relevant for Management

4.1. International conservation and legal status of the species

4.1.1. IUCN status

Sousa teuszii was listed as Critically Endangered in 2017 (Collins et al., 2017). The justification for the change from the previous designation of Vulnerable in 2012 to Critically Endangered includes the following text:

'The available information, much of it characterized by high levels of uncertainty, suggests that the Atlantic Humpback Dolphin merits classification as Critically Endangered (CR) under criteria A3cd+4cd. For the A criterion, a reduction of more than 80% in the total population over three *S. teuszii* generations (~75 years) is suspected, with declines likely to have begun with the rapid expansion of West African coastal fisheries during the 1980s, and bycatch likely to increase as new areas are targeted and fishery pressures increase. The reduction has not ceased, nor have its causes – nor is there any reason to think they will in the foreseeable future. The inference and suspicion of the large decline in population size are based on the declining quality of the species' habitat (subcriterion c) and its vulnerability to mortality in artisanal fisheries (subcriterion d).'

4.1.2. CITES Appendices

All species of the genus Sousa have been listed on Appendix I of the Convention on International Trade in Endangered Species of Wild Flora and Fauna (CITES) since 1979. Listing on Appendix I is defined as follows by CITES (taken from the CITES Website on 15 February, 2022: https://cites.org/eng/app/index.php):

Appendix I lists species that are the most endangered among CITES-listed animals and plants (see <u>Article II, paragraph 1</u> of the Convention). They are threatened with extinction and CITES prohibits international trade in specimens of these species except when the purpose of the import is not commercial (see <u>Article III</u>), for instance for scientific research. In these exceptional cases, trade may take place provided it is authorized by the granting of both an import permit and an export permit (or re-export certificate). <u>Article VII</u> of the Convention provides for a number of exemptions to this general prohibition.

4.1.3. CMS Appendices

Sousa teuszii was listed on CMS Appendix II in 1991 and in 2007 was also added to Appendix I. The additional Appendix I listing was justified in large part by the extensive evidence produced through the two CMS-supported West African Cetacean Research and Conservation Programme (WAFCET) projects conducted during the late 1990s to collect information on *S. teuszii* and other cetacean species and to stimulate regional involvement in conservation efforts (Van Waerebeek et al., 2003b; Van Waerebeek et al., 2003c). Inclusion on CMS Appendix I is defined as follows (taken from the CMS Website on 15 February, 2002): https://www.cms.int/en/species/appendix-i-ii-

cms#:~:text=Appendix%201%20comprises%20migratory%20species.the%20near%20future%E2
%80%9D%20(Res.):

Appendix I comprises migratory species that have been assessed as being in danger of extinction throughout all or a significant portion of their range. The Conference of the Parties has further interpreted the term "endangered" as meaning "facing a very high risk of extinction in the wild in the near future" (<u>Res. 11.33</u> paragraph 1). Res. 11.33 also defines a general correspondence between the term 'endangered' as defined within CMS and the IUCN Red List Criteria (Version 3.1).

Parties that are a Range State to a migratory species listed in Appendix I shall endeavour to strictly protect them by: prohibiting the taking of such species, with very restricted scope for exceptions; conserving and where appropriate restoring their habitats; preventing, removing or mitigating obstacles to their migration and controlling other factors that might endanger them.

The following table adapted from Weir et al. (2021) includes a chronological list of milestones in conservation of *S. teuszii*, many of which have been catalysed and supported by the CMS.

Table 4: *S. teuszii* conservation milestones (adapted from Weir, C. R., G. Minton, and T. J. Q. Collins. 2021. Conservation of Africa's Most Imperiled Cetacean, the Atlantic Humpback Dolphin (*Sousa teuszii*), The Encyclopedia of Conservation: Reference Module in Earth Systems and Environmental Sciences. Elsevier. p. 1-12.)

Year	Milestone
1892	Species first described by Kükenthal from a carcass collected by Eduard Tëusz in Cameroon
1979	Sousa genus listed on Convention on International Trade in Endangered Species of Wild Flora
	and Fauna (CITES) Appendix I
1991	Listed on the Convention on Migratory Species (CMS) Appendix II
1994	Listed as 'Insufficiently Known' on the IUCN Red List
1996	Listed as 'Data Deficient' on the IUCN Red List
1997-	West African Cetacean Research and Conservation Programme (WAFCET) project 1:
1998	investigation into the status of cetaceans in Senegal, The Gambia and Guinea-Bissau. Run by
	COREWAM and funded by UNEP/CMS (report available <u>here</u>)
1999-	WAFCET project 2: conservation of cetaceans in The Gambia and Senegal 1999-2001, and status
2001	of the Atlantic humpback dolphin. Run by COREWAM and funded by UNEP/CMS, with emphasis
	on the <i>S. teuszii</i> (report available <u>here</u>)
2000	CMS workshop in Conakry, Guinea, on the Conservation and management of small cetaceans of
	<i>the coast of Africa</i> (report available <u>here</u>)
2002	International Whaling Commission (IWC) Scientific Committee's Small Cetacean Subcommittee
	focuses on Sousa species, catalysing a genus-wide review
2004	Based on WAFCET-1 and 2, publication of the first extensive species review highlighting threats,
	data gaps and conservation concerns (Van Waerebeek et al., 2004)
2007	CMS WATCH (Western African Talks on Cetaceans and their Habitats) meeting in Tenerife, to
	consider a Memorandum of Understanding Concerning the Conservation of the Manatee and
	Small Cetaceans of Western Africa and Macaronesia
2007	S. <i>teuszii</i> Listed on CMS Appendix I
2008	CMS WATCH II meeting held in Lomé, Togo. Final negotiation and signing of the Memorandum
	of Understanding Concerning the Conservation of the Manatee and Small Cetaceans of Western
	Africa and Macaronesia, including a Small Cetacean Action Plan adopted in Annex II of the MoU
2008	S. teuszii listed as 'Vulnerable' on the IUCN Red List of Threatened Species
2010	International Whaling Commission (IWC) Scientific Committee focuses on African cetaceans, with
	a wide range of recommendations specific to S. teuszii (IWC, 2011a)
2011	Collaborative paper published highlighting shared and increasing concerns over species status
	and recommendations for action (Weir et al., 2011)
2012	S. teuszii listed as 'Vulnerable' on the IUCN Red List (Reeves et al., 2012)
2012	CMS published Technical Series No. 26 'Conserving cetaceans and manatees in the western
	African region' (CMS 2012, available <u>here</u>)
2017	CMS Concerted Action (CA) adopted for the species (available here)
2017	S. teuszii listed as 'Critically Endangered' on the IUCN Red List (Collins, 2015; Collins et al., 2017
	– available <u>here</u>
2018	S. teuszii identified during an IUCN workshop as one of the seven small cetacean species most
	in need of urgent conservation intervention and Integrated Conservation Planning (Taylor et al.,
	2020 – available <u>here</u>)
2019	Meeting at the World Marine Mammal Conference in Barcelona led to the formation of the
	Consortium for the Conservation of the Atlantic Humpback Dolphin (CCAHD)
2020	CMS Concerted Action extended to 2023 allow more time for implementation (available here)
2020 2020	CMS Concerted Action extended to 2023 allow more time for implementation (available <u>here</u>) Formation of the Consortium for the Conservation of the Atlantic Humpback Dolphin (<u>CCAHD</u>)

2021 Petition to list *S. teuszii* as Endangered under the US Endangered Species Act (90-day finding determined the petition merited review – review still underway as of March 2022 – available <u>here</u>).

4.2. Relevant IGOs/RIEOs by Country

All *S. teuszii* range countries are Parties to the Convention on Biological Diversity, CITES, and the <u>Abidjan Convention</u> (note that the Non-Self Governing Territory of Western Sahara is not a country, and as such cannot accede to any convention). Most countries are also Signatories/Parties to a number of other relevant treaties and conventions, including the International Whaling Commission (IWC), the Convention on Migratory Species (CMS), and the CMS West African Aquatic Mammals MoU. See Table 5 for more details.

Table 5: *S. teuszii* range countries and their status in relation to international and regional conservation treaties relevant to cetacean conservation.

Country/Territory	Abidjan Convention	International Whaling Commission (IWC)	Convention on Migratory Species (CMS)	CMS Western African Aquatic Mammals MoU	Convention on Biological Diversity (CBD)	CITES
Angola	yes	no	yes	yes	yes	yes
Benin	yes	yes	yes	yes	yes	yes
Cameroon	yes	yes	yes	no	yes	yes
Cote D'Ivoire	yes	yes	yes	yes	yes	yes
Democratic Republic of the Congo	yes	no	yes	no	yes	yes
Equatorial Guinea	yes	no	yes	yes	yes	yes
Gabon	yes	yes	yes	yes	yes	yes
Ghana	yes	yes	yes	yes	yes	yes
Guinea	yes	yes	yes	yes	yes	yes
Guineau-Bissau	yes	yes	yes	yes	yes	yes
Liberia	yes	no	yes	yes	yes	yes
Mauritania	yes	yes	yes	yes	yes	yes
Nigeria	yes	no	yes	no	yes	yes
Republic of Congo	yes	yes	yes	yes	yes	yes
Senegal	yes	yes	yes	no	yes	yes
Sierra Leone	yes	no	no	no	yes	yes
The Gambia	yes	yes	yes	no	yes	yes
Тодо	yes	yes	yes	yes	yes	yes

Western Sahara ³ , Non- Self Governing Territory of	N/A	N/A	N/A	N/A	N/A
--	-----	-----	-----	-----	-----

4.3. Relevant organizations operating in the area by country

A list of organisations and stakeholders involved in *S. teuszii* research and conservation can be found in Annex 3 (<u>available here</u>), which is kept separate to allow updates as and when required. This includes all partners of the Consortium for the Conservation of the Atlantic Humpback Dolphin (CCAHD), and a number of other recognised actors including government agencies, NGOs and academic institutions.

4.4. National legislation relevant to the species

In reviewing relevant legislation for 17 confirmed and potential range States, four primary issues were identified.

First, the majority of States do not specifically list the Atlantic humpback dolphin as a "protected" species but instead only include it within general categories such as "marine mammals," "aquatic animals," or "Family *Delphinidae.*" Thus, protections are not tailored to the particular circumstances or threats facing the Atlantic humpback dolphin.

Second, approximately one third of the States predicate inclusion within these general categories on a further official designation of the species as e.g., "endangered," "vulnerable," or "rare." However, with few exceptions, either no such designations were located in the State's legal provisions, or the existing designations did not extend to the Atlantic humpback dolphin (specifically or generally).

Third, in those instances where a species is protected under both the fisheries and wildlife laws, it was occasionally unclear which penalty applied and which governmental authority had primary jurisdiction.

Fourth and finally, while a few States require the immediate release of protected aquatic animals, only one State included specific protections against bycatch of such species. This issue is of great significance because bycatch is one of the primary threats to the Atlantic humpback dolphin.

In addition to the above-described primary issues, there are two secondary issues of note. First, in several cases, the level of penalties was not set sufficiently high to foster deterrence. The best penalty schemes applied large penalties paired with ancillary sanctions, including license/permit suspension and doubled fines for recidivism. Second, some States define "protected species" as including species listed under international treaties. Nevertheless, even for States where such listings are supposed to be automatically included within domestic legislation, most legal commentators agree that it is best practice to pass specific, domestic legislation protecting these internationally designated species.

Details are provided in Annex 2: Overview of relevant national legislation by country (<u>available</u> <u>here</u>), which is kept separate to allow updates as and when required.

³ Western Sahara is listed in the United Nations list of Non-Self-Governing Territories since 1963 under Article 73e of the Charter of the United Nations.

4.5. Relevance of US Marine Mammal Protection Act (MMPA) Import ruling

The US Marine Mammal Protection Act (MMPA) (US Department of Commerce, 1972) was enacted in 1972. In 2016, the US governmental agency primarily responsible for administering the MMPA published the <u>MMPA Imports Rule implementing a key MMPA provision protecting marine mammals from bycatch in foreign fisheries. The MMPA Imports Rule</u>:

.... establishes conditions for evaluating a harvesting nation's regulatory program to address incidental and measures to address intentional mortality and serious injury of marine mammals in fisheries that export fish and fish products to the United States. Under this rule, fish and fish products from fisheries identified by the Assistant Administrator in the List of Foreign Fisheries can only be imported into the United States if the harvesting nation has applied for and received a comparability finding from NMFS. The rule establishes procedures that a harvesting nation must follow and conditions to meet, to receive a comparability finding for a fishery. The rule also establishes provisions for intermediary nations to ensure that intermediary nations do not import, and re-export to the United States, fish or fish products subject to an import prohibition. Agency actions and recommendations under this rule will be in accordance with U.S. obligations under applicable international law, including, among others, the World Trade Organization (WTO) Agreement. (NOAA, 2016)

A number of *S. teuszii range* countries are included on the US List of Foreign Fisheries as having fisheries that export to the US, with particular fisheries that are associated with marine mammal bycatch. *Sousa teuszii* is listed as a possible bycatch species for some of these fisheries, although these listings may not be based on robust data that actually analyse the fisheries in relation to their overlap with *S. teuszii* habitat. This ruling may help to provide external motivation for *S. teuszii* range countries with fisheries exports to the US to invest more in the accurate assessment of marine mammal populations in their waters, and the possible impacts of fisheris on these poulatins.

5. Framework for Action

5.1. Goal

To promote the long-term sustainability of Atlantic humpback dolphin (*Sousa teuszii*) populations and their habitats by reducing the negative effects of human activities through research, awareness, capacity-building and action.

5.2. Objectives, Actions and Results

The tables below align the threats and gaps described in Section 2 with objectives and recommended priority actions to address these threats. The majority of these recommended actions draw from previous threat assessments (e.g. CMS, 2012; Weir and Collins, 2020), especially those most recently compiled through a systematic assessment of short- and medium-term priority actions undertaken by the Consortium for the Conservation of the Atlantic humpback dolphin in 2020 (CCAHD, 2020). Threat rankings correspond to the categories in Table 2 above. All of the recommended actions will be most effective if they are implemented through collaboration at multiple levels: 1) collaboration between stakeholders within each range country to maximise the effective use of resources and expertise, and ensure that the results of research and awareness-raising activities can support the design and implementation of effective policy and management; and 2) regional collaboration between stakeholders in different *Sousa teuszii* range countries to ensure that knowledge and experience gained in one country can be used to most effectively implement conservation action in another, especially in countries where cross-border populations are suspected to occur (e.g. Congo-Gabon, Senegal-Gambia, and Guinea-Guinea-Bissau).

For each threat/gap, a number of objectives and corresponding actions are prioritized (Essential, high, medium, low) and assigned a desired timescale as follows:

- Immediate: to be completed with the next year
- Short: to be completed within 3 years
- Medium: to be completed within the next 5 years
- Long: to be completed within the next 10 years
- Ongoing: currently being implemented and should continue
- Completed: completed during preparation of the Action Plan

Table 6: Objectives, Actions and Results: Note that there is considerable repetition, as some actions address multiple threats/gaps. The actions are referred to only briefly in the tables below. The text in Annex 1 provides more detailed justifications and descriptions for each activity along with its corresponding Action number in the table below. Note also that all recommended actions should take into account the welfare and safety of humans, as well as dolphins. To avoid repetition and wordiness we have not specified any health and safety measures associated with these recommendations. However, best practice should be followed in all cases to prevent disease transmission, accident or injury wherever relevant.

Threat 1. Fisheries I	bycatch (Risk ranking: Catastrophic)		
Result	Action	Priority (Essential, high, medium, low)	Timescale
	knowledge of where <i>S. teuszii</i> bycatch is occurrin responsible so that appropriate mitigation measure		
1.1.1 <i>S. teuszii</i> bycatch hotspots are mapped in order to know where to target mitigation efforts	1.1.1.1 Conduct Local Ecological Knowledge (LEK) surveys in coastal communities in as many <i>S. teuszii</i> range countries (confirmed and unconfirmed) as possible (Annex 1, Sec 1.3).	Essential	Immediate - Short
	1.1.1.2 Catalyse and support the formation of stranding/bycatch reporting networks (Annex 1, Sec 3.6).	High	Short
	1.1.1.3 Conduct training for stranding responders to be able to identify signs of fisheries interactions (Annex 1, Sec 3.5)	High	Short- medium
	1.1.1.4 Conduct Bycatch Risk Assessments (e.g. Hines et al 2021) in all those locations where sufficient information is available on fishing effort and <i>S. teuszii</i> distribution (Annex 1, Sec 1.7).	High	Short
1.1.2 Fisheries and fishing gears most often involved in <i>S.</i> <i>teuszii</i> bycatch are identified and described.	1.1.2.1 Conduct LEK surveys in coastal communities in as many <i>S. teuszii</i> range countries (confirmed and unconfirmed) as possible. (Annex 1, Sec 1.3).	Essential	Immediate - Short
	1.1.2.2 Include observations and documentation of active fishing effort in protocols for boat-based surveys (Annex 1, Sec 1.1 and 1.2).	High	Immediate- short
	and test viable bycatch reduction methods		
1.2.1 Viable bycatch reduction methods are tested and available for use in similar	1.2.1.1 Identify fishing communities willing to collaborate with research teams to develop and trial reduction methods – could include time-	High	Immediate- short

Threat 1. Fisheries	bycatch (Risk ranking: Catastrophic)		
Result	Action	Priority (Essential, high, medium, low)	Timescale
fisheries in the S.	area closures, alternatives to gillnets, etc.		
<i>teuszii</i> range.	(Annex 1, Sec 1.8)		
	1.2.2.2 Design and conduct scientifically	High	Short-
	robust trials to determine whether measures		medium
	reduce bycatch without negatively impacting		
	target catch. (Annex 1, Sec 1.8).		
	ent effective bycatch reduction policies		
1.3.1 Bycatch-	1.3.1.1 Engage relevant government	Essential	Immediate-
associated gears are	stakeholders responsible for fisheries and		short
no longer used in core	wildlife management to raise awareness of		
areas of S. teuszii	importance of addressing <i>S. teuszii</i> bycatch		
habitat.	and of options for mitigation, including		
	regulatory and policy instruments. (Annex 1,		
	Sec. 3.4, Sec. 3.9).		
	1.3.1.2 Engage relevant IGO stakeholders	Essential	Immediate-
	responsible for fisheries and wildlife		Short
	management (e.g. FAO, RFMOs, IWC, IUCN		
	etc.) to raise awareness of importance of		
	addressing <i>S. teuszii</i> bycatch and of options for mitigation. (Annex 1, Sec. 3.4).		
	1.3.1.3 Create protected areas and/or	High	Medium-
	implement time area closures to reduce or		long
	eliminate bycatch-causing fishing gears in core		Ŭ
	S. teuszii habitat. (Annex 1, Sec. 4.4).		
	1.3.3.4 Legally mandate and enforce the use	High	Medium-
	of more selective fishing gears that will not	_	long
	cause bycatch in core <i>S. teuszii</i> habitat.		-
	(Annex 1, Section 3.9, 4.3, 4.4)		
	1.3.3.5 Engage the help of NGOs and other	High	Immediate-
	local stakeholders to encourage coastal	_	short
	communities to comply with gear regulations.		

Threat 2. Utilization of mea	t for bait, wild meat trade, or food (Risk ra	anking: ma	ajor)			
Result	Action	Priority	Timescale			
	ber of unintentionally killed S. teuszii and other of	cetacean ca	rcasses that			
can be used for any commercial purposes						
2.1.1 Bycatch of S. teuszii is	2.1.1.1 See matrix for Threat 1 above	Essential	Medium-			
reduced so that fewer			long			
carcasses are available for						
bait, trade, or food						
2.1.2 Other threats are	2.1.2.1 Create/sustain marine protected	High	Medium-			
removed from core S. teuszii	areas where all potentially threatening human		long			
habitats	activity and coastal development are					
	prohibited through e.g. the implementation of					
	strong management plans that directly					
	address threats to the <i>S. teuszii</i> in a specific					
	protected area. (Annex 1, Sec 3.9, Sec. 4.4)					
	2.1.2.2 Ensure effective Environmental and	High	Medium-			
	Social Impact Assessment processes,		Long			
	accompanied by mitigation and monitoring					
	plans, are in place that take <i>S. teuszii</i> threats					
	and habitat requirements into account.					
Objective 2.2: Step direct hunt	(Annex 1, Sec. 2.4)	ouro or io de	avalaping			
2.2.1 Coastal communities	ing of <i>S. teuszii</i> in those communities where it oc 2.2.1.1 Conduct community workshops to		Short-			
have knowledge and	raise awareness of <i>S. teuszii</i> as an intelligent	High	medium			
motivation a to stop hunting	mammal, protected under law and Critically		medium			
motivation a to stop numing	Endangered. Include relevant government					
	stakeholders who can explain existing legal					
	protections and involve communities in					
	monitoring and enforcement of protections.					
	(Annex 1, Sec 2.1 and 3.2)					
	2.2.1.2 Create a sense of community	High	Short-			
	stewardship through identifying and training	5	medium			
	coastal community focal points for sighting					
	and stranding networks – including incentives					
	like phone credit, certificates of recognition,					
	and support for eco-tourism ventures.					
	(Annex 1, Sec 3.6)					
2.2.2 Government agencies	2.2.2.1 Ensure that relevant national and	High	Short-			
responsible for design,	regional government agencies have the		medium			
implementation and	capacity, equipment and funds to allow them					
enforcement of legal	to allocate resources where they are needed					
protections for <i>S. teuszii</i> have	for effective planning, design,					
the knowledge and resources	implementation, and enforcement of					
required to work effectively	protection measures. (Annex 1, Sec 3.4, Sec.					
	3.9)	L L'auto	Ohart			
	2.2.2.2 Support training for local government	High	Short-			
	agents and work with them to design		medium			
	programs for monitoring and enforcement					
	(Annex 1, Sec. 3.5)					

Threat 3. Habitat loss and degradation (including underwater noise from shipping and construction) (Risk ranking: major)				
Result	Action	Priority	Timescale	
	S. teuszii habitats that need to be protected			
3.1.1 <i>S. teuszii</i> habitats are mapped and characterised throughout possible range.	3.1.1.1 Conduct Local Ecological Knowledge (LEK) interviews, fish landing site surveys and use citizen science apps to gather and report knowledge from local communities about the presence/absence of <i>S.</i> <i>teuszii</i> . (Annex 1, Sec 1.3)	Essential	Immediate- short	
	3.1.1.2 Conduct boat-based surveys to map <i>S. teuszii</i> distribution, and characteristics of preferred habitat that need to be maintained. (Annex 1, Sec 1.1 and Sec 1.2)	Essential	Immediate- short	
	3.1.1.3 Conduct passive acoustic surveys to detect presence/absence of <i>S. teuszii</i> . (Annex 1, Sec 1.6)	High	Short-medium	
	3.1.1.4 Undertake habitat suitability analysis in areas of known, unknown, and possible former <i>S. teuszii</i> distribution to identify areas where research should be conducted and/or habitats should be restored.	Medium	Medium-long	
	assess the threat severity of ongoing and p szii habitat loss and degradation	planned activities/c	levelopments	
3.2.1 An inventory of coastal projects is available to stakeholders involved in <i>S. teuszii</i> conservation and management	3.2.1.1 Conduct an inventory of coastal development projects and compile them in a database, noting where Environmental and Social Impact Assessments have been conducted. (Annex 1, Sec 1.4)	High	Short-medium	
degradation	ate the impacts of human activities likely to	lead to S. teuszii r	abitat loss or	
3.3.1 Government agencies responsible for assessing and approving new developments take <i>S.</i> <i>teuszii</i> habitat requirements and potential impacts into account.	3.3.1.1 Engage relevant government agencies and industry stakeholders responsible for coastal and marine development activities especially those who need to meet lenders requirements for Critical Habitat assessments (under the IFC framework)) to raise awareness of the impact these activities can have on <i>S. teuszii</i> . (Annex 1, Sec 3.4)	High	Short-medium	
	3.3.1.2 Draft guidelines on best practice in relation to <i>S. teuszii</i> needs, to assist those drafting and evaluating Environmental Impact Assessments. (Annex 1, Sec 2.4)	High	Short-medium	
3.3.2 Core <i>S. teuszii</i> habitat is protected from any activities that will lead to loss or degradation.	3.3.2.1 Designate protected areas where human activities that would lead to habitat loss or degradation are not permitted, for example through the implementation of strong management plans that directly address threats to the <i>S. teuszii</i> in a specific protected area (Annex 1, Sec 3.9, Sec 4.4)	High	Medium-long	
	3.3.2.2 Support those responsible for managing protected areas to make sure	High	Short-medium	

Threat 3. Habitat loss and degradation (including underwater noise from shipping and construction) (Risk ranking: major)			
Result	Action	Priority	Timescale
	they have the knowledge and resources		
	to effectively protect Sousa habitat		
	(Annex 1, Sec 3.4, Sec 3.5)		

Threat 4. Data deficits (Risk Ranking – major)				
Result	Action	Priority	Timescale	
Objective 4.1: Improve knowledge	of the species' spatial and temporal distribut	tion		
4.1.1 <i>S. teuszii</i> habitats are mapped and characterised throughout possible range.	4.1.1.1 Conduct Local Ecological Knowledge (LEK) interviews, landing site surveys and use citizen science apps to harvest knowledge from local communities about the presence/absence of <i>S. teuszii</i> . (Annex 1, Sec 1.3)	Essential	Immediate- short	
	4.1.1.2 Conduct boat-based surveys to map <i>S. teuszii</i> distribution, and characteristics of preferred habitat that need to be maintained. (Annex 1, Sec 1.1 and Sec 1.2)	Essential	Immediate- short	
	4.1.1.3 Conduct passive acoustic surveys to detect presence/absence of <i>S. teuszii</i> . (Annex 1, Sec 1.6)	High	Short- medium	
	4.1.1.4 Undertake habitat suitability analysis in areas of known, unknown, and possible former <i>S. teuszii</i> distribution to identify areas where research should be conducted and/or habitats should be restored.	Medium	Medium- long	
Objective 4.2: Understand the sp	ecies' relative or absolute abundance and/or	population t	rends.	
4.2.1 Relative abundance data is available for a number of <i>S.</i> <i>teuszii</i> habitats to allow identification of hotspots and potential trends over time.	4.2.1.1 Conduct boat surveys in a manner that allows comparison of survey effort and encounter rates between regions, seasons and/or years. (Annex 1, Sec 1.1 and Sec 1.2)	High	Immediate- short	
	4.2.1.2 Conduct LEK interview surveys with fishers with a wide age range and breadth of experience to provide perspective on whether populations have increased, decreased, or remained stable over time. (Annex 1, Sec 1.3)	High	Immediate- short	
4.2.2 Absolute abundance data is available for as many <i>S. teuszii</i> populations as possible	4.2.2.1 Conduct vessel-based surveys that allow photo-identification of individual dolphins and the establishment of photo- identification catalogues for populations so that mark-recapture models can be used to estimate population size. (Annex 1, Sec 1.1 and Sec 1.2)	High	Immediate- short	
Objective 4.3: Better understand issues of site fidelity, population connectivity and movements within and between populations				
4.3.1 Individuals in key locations are identified photographically allowing analysis of movements within and between study sites	4.3.1.1 Conduct vessel-based surveys that allow photo-identification of individual dolphins and the establishment of photo- identification catalogues for populations so they can be recognized over time either within the same study site or between two adjacent (cross-border)	High	Short- medium	

Threat 4. Data deficits (Risk R	anking – major)	1	1
Result	Action	Priority	Timescale
	study sites. (Annex 1, Sec 1.1 and Sec 1.2)		
	4.3.1.2 Facilitate comparison of photo- identification catalogues between study sites through collaboration and through standardization of catalogue formats.	High	Short- medium
4.3.2 Genetic samples are available from multiple <i>S. teuszii</i> populations allowing analysis of population connectivity and/or 'stock' identity, as well as evaluating genetic diversity to understand populations that might require conservation prioritization due to low diversity.	4.3.2.1 Catalyse and support the formation of stranding/bycatch reporting networks. (Annex 1, Sec 3.6)	High	Short- medium
	4.3.2.2 Conduct training for stranding responders to be able to collect and store genetic samples (Annex 1, Sec 3.5)	High	Short- medium
	4.3.2.3 Supply stranding response manuals and stranding response kits to stranding responders (Annex 1, Sec 2.2, Sec 2.3)	High	Short- medium
	4.3.2.4 Conduct biopsy sampling of live dolphins ONLY in populations where a thorough risk assessment has been conducted to ensure that it would not put dolphins at risk and where trained personnel and appropriate equipment are available (genetic material could eventually be used for individual recognition and identification of sampled individuals at a later date – e.g. if they are stranded) (Annex 1, Sec 4.1)	Medium	Medium- long
order to better model potential impa	ssues related to diet, health, physiology and acts of threats and population trajectories, as were ever required to rehabilitate injured anir	well as to p	repare for
4.4.1 <i>S. teuszii</i> prey species are identified in order to better understand overlap with fisheries and potential impacts of habitat or climate change	4.4.1.1 Boat surveys include careful observation of feeding <i>S. teuszii</i> to photograph and identify prey where possible (e.g. Weir, 2016). (Annex 1, Sec 1.1 and Sec 1.2)	Medium	Medium
	4.4.1.2 Stranding responders are trained to collect stomach contents from specimens and to collaborate with fisheries ID experts to identify otoliths and/or squid beaks or other prey remains. (Annex 1, Sec 2.2, Sec 2.3)	Medium	Medium
	4.4.1.3 Supply stranding response manuals and stranding response kits to stranding responders. (Annex 1, Sec 2.2, Sec 2.3)	High	Short
	4.4.1.4 Conduct biopsy sampling ONLY in populations where a thorough risk assessment has been conducted to ensure that it would not put dolphins at risk, and where trained personnel and	Low	Long

Threat 4. Data deficits (Risk Ranking – major)			
Result	Action	Priority	Timescale
	appropriate equipment are available, in order to identify prey species from stable isotope analysis. (Annex 1, Sec 4.1)		
4.4.2 Pathology or other threats to <i>S. teuszii</i> health are assessed and described	4.4.2.1 Boat surveys include efforts to obtain high-resolution images that would allow detection of external signs of pathology, non-lethal predation or human- induced scarring. (Annex 1, Sec 1.1 and Sec 1.2)	High	Immediate
	4.4.2.2 Water sampling is conducted in core <i>S. teuszii</i> habitats to detect contaminant levels and/or water-borne pathogens. (Annex 1, Sec 1.1 and Sec 1.2)	Medium	Medium- long
	4.4.2.3 Stranding responders are trained and supported to document and collect samples needed to diagnose cause of mortality and/or sub-lethal pathology/disease. (Annex 1, Sec 2.2, Sec 2.3)	High	Short- medium
	4.4.2.4 Supply stranding response manuals and stranding response kits to stranding responders. (Annex 1, Sec 2.2, Sec 2.3)	High	Medium
4.4.3 Basic data on life history and reproductive parameters is available	4.4.3.1 Boat surveys include photo- identification protocols and the establishment of photo-identification catalogues allows individuals to be monitored over time, potentially providing information on when females begin to reproduce and calving intervals. (Annex 1, Sec 1.1 and Sec 1.2)	Medium	Medium- long
	4.4.3.2 Necropsies performed on <i>S.</i> <i>teuszii</i> include collection of teeth to allow aging by growth layer groups, and more advanced examination of reproductive organs to determine sexual maturity and (for females) number of parturitions. (Annex 1, Sec 2.2, Sec 2.3)	Medium	Medium- long
4.4.4 Basic data on physiological statistics and responses is available	4.4.4.1 Opportunistically collect data on vital statistics (respiratory rates, heart rates) from live stranded or entrapped individuals, where collecting such data does not put an individual at further risk.	Medium	Medium- long

Threat 5. Resource and Capacity deficits (Risk ranking: major)				
Result	Action	Priority	Timescale	
Objective 5.1: Mobilise and	d create resources to support <i>S. teuszii</i> con	servation		
5.1.1 Funding is available to support the range of activities recommended in this Action Plan	5.1.1.1 Create a shared platform that can raise awareness of the urgent need for <i>S. teuszii</i> conservation and raise funds to support research and conservation actions. (Annex 1, Sec. 3.3)	Essential	Immediate- short	
	5.1.1.2 Create a platform that can receive and administer funds, ensuring that funding gets to practitioners on the	Essential	Immediate- short	

Threat 5. Resource and	Capacity deficits (Risk ranking: maj	or)	
Result	Action	Priority	Timescale
Rooun	ground in range countries to implement	Thomy	Thilocoulo
	effective research and conservation.		
	5.1.1.3 Support range country NGOs	Essential	Immediate-
	and other range country stakeholders in	Losenilai	short
			SHOL
	funding applications.	Lliada	Madiuma lanar
	5.1.1.4 Support range countries in	High	Medium-long
	designing sustainable funding		
	mechanisms, including, where possible,		
	the use of penalties or fines for		
	infractions of laws protecting S. teuszii		
	for conservation actions. (Annex 1, Sec		
	3.9)		
5.1.2 Communication and	5.1.2.1 Create outreach and	Essential	Immediate-
outreach materials area	communication tools for schools, coastal		short
available for a range of	communities, government and industry		
different stakeholder	stakeholders, and potential funders.		
groups	(Annex 1, Sec 2.1, Sec 3.3)		
	5.1.2.2 Disseminate outreach and	Essential	Short
	communication tools through a		
	centralized website, social media, ,		
	electronic press, documentaries and		
	story-telling, community radio,		
	community workshops, government		
	engagements etc. (Annex 1, Sec 3.3)	Lliada	Chart
5.1.3 Resources are	5.1.3.1 Create easy-to-follow, illustrated	High	Short
available to support	data collection manuals, datasheet and		
research	database templates, survey protocols,		
practitioners/data	equipment lists and specifications,		
collectors	smartphone apps (e.g., SIREN ⁴), and		
	other tools to support data collectors.		
	(Annex 1, Sec 2.2)		
	5.1.3.2 Create and distribute stranding	High	Short
	kits for stranding responders to facilitate		
	data collection from carcasses. (Annex		
	1, Sec 2.3)		
	5.1.3.3 Create an equipment 'library'	Medium	Short-long
	where expensive items of equipment,		Ŭ
	such as good quality cameras for photo-		
	ID, water parameter meters, etc. can be		
	loaned to research groups.		
Objective 5.2: Support cap	acity building for a wide range of stakehold	ers	
5.2.1 International	5.2.1.1 Create and/or maintain a	Essential	Immediate
collaboration and	regional/international platform to foster		
networking facilitates	information and resource sharing with		
sharing of information and	and between all stakeholders concerned		
resources	with <i>S. teuszii</i> conservation. (Annex 1,		
100001000	Sec 3.3)		
5.2.2 Coastal	5.2.2.1 Conduct community workshops;	Essential	Immediate
		LOOCIUM	inimediate
Communities are	identify and train coastal community		
empowered and have the	focal points for stranding and reporting		
•			
knowledge and resources	networks, promote the use of citizen		
knowledge and resources required to participate in	science smartphone apps, where		
knowledge and resources required to participate in <i>S. teuszii</i> research and conservation			

⁴ https://www.ammco.org/telecharger_siren

Threat 5. Resource and Capacity deficits (Risk ranking: major)				
Result	Action	Priority	Timescale	
	threat/bycatch mitigation methods.			
	(Annex 1, Sec 3.2)			
	5.2.2.2 Support local communities and	High	Short-medium	
	provide them with the tools necessary to			
	engage in conservation advocacy.			
5.2.3 Range country	5.2.3.1 Identify and support range-	Essential	Immediate	
scientists, NGOs and	country candidates for training and			
other data collectors are	mentoring to develop higher-level			
trained and supported	research skills, ideally with the			
	framework of working toward higher			
	degrees (MSc/PhD). (Annex 1, Sec 3.7,			
	3.8).	1 li ada	Short-medium	
	5.2.3.2 Identify and support range country academic and research entities	High	Snort-mealum	
	that can foster capacity building for range			
	country scientists.			
	5.2.3.3 Organize regional workshops	High	Short-medium	
	and meetings for training and information	riigii	Chort medium	
	exchange.			
5.2.4 Relevant	5.2.4.1 Conduct government	Essential	Immediate	
government agencies	stakeholder engagement meetings –			
have the knowledge, tools	both within individual range countries to			
and resources required to	promote cross-agency collaboration,			
implement effective S.	and, if possible, in regional contexts to			
<i>teuszii</i> conservation	promote cross-border/international			
policies	exchange of experience and knowledge.			
	(Annex 1, Sec 3.4, and Annex 2).			

Threat 6. Prey depletion (Risk ranking: moderate)			
Result	Action	Priority	Timescale
	be <i>S. teuszii</i> prey species and assess their over ther as target fish or bycatch in fisheries)	lap with	
6.1.1 <i>S. teuszii</i> prey species are accurately identified	6.1.1.1 Boat surveys include careful observation of feeding <i>S. teuszii</i> to photograph and identify prey where possible (e.g. Weir, 2016). (Annex 1, Sec 1.1, 1.2).	Medium	Immediate- short
	6.1.1.2 Stranding responders are trained to collect stomach contents from specimens and collaborate with fisheries ID experts to identify otoliths and/or squid beaks or other prey remains. (Annex 1, Sec 3.5)	Medium	Medium
	6.1.1.3 Supply stranding response manuals and stranding response and sample collection kits to stranding responders. (Annex 1, Sec 2.2, Sec 2.3)	High	Short- medium
6.1.2 Both target and bycatch products in coastal fisheries are assessed and overlap with <i>S. teuszii</i> prey identified.	6.1.2.1 Conduct Local Ecological Knowledge (LEK) interviews and fish landing site inspections to describe composition of catches in <i>S. teuszii</i> habitat and assess overlap with <i>S. teuszii</i> prey species (Annex 1, Sec 1.3)	High	Immediate- short
Objective 6.2: Assess whether overfishing or climate change could lead to significant depletion of key prey species in the short, medium or long term			
6.2.1 Key prey species' population/stock trends are modelled	6.2.1.1 Conduct modelling exercises on known prey species based on available fisheries data	Medium	Short- medium

Threat 7. Climate change (Risk ranking: Potentially major, but uncertain)			
Result	Action	Priority	Timescale
Objective 7.1: Describe S. teuszii preferred habitat parameters that are likely to be influenced by			
climate change (e.g. temperature, salinity, turbidity, pH).			
7.1.1 S. teuszii	7.1.1.1 Boat survey protocols include water	Medium	Immediate-
preferred habitat	sampling of temperature, salinity, turbidity, pH, etc.		short
parameters are	using multimeters, CTD's etc. and analyses of		
accurately described in	collected data include habitat modelling (potentially		
as many populations as	through international collaborations and training		
possible	workshops to build local capacity for modelling work).		
	(Annex 1, Sec 1.2, 1.3)		
	7.1.1.2 Conduct literature searches to determine	Medium	Short-
	whether other coastal studies (fisheries, EIAs etc)		medium
	have described habitat parameters in known S.		
	<i>teuszii</i> habitats.		
Objective 7.2: Model the likely impacts of climate change on <i>S. teuszii</i> preferred habitats			
7.2.1 Projected	7.2.1.1 Conduct a modelling exercise using all	High	Short-
impacts of climate	available data on precited climate-related changes to		medium
change on known and	S. teuszii habitat with a focus on the parameters		
predicted S. teuszii	found to be significant predictors of suitability.		
habitats are modelled.			

References

- Adeola, A. O., A. S. Akingboye, O. T. Ore, O. A. Oluwajana, A. H. Adewole, D. B. Olawade, and A. C. Ogunyele. 2022. Crude oil exploration in Africa: socio-economic implications, environmental impacts, and mitigation strategies. Environment Systems and Decisions 42(1):26-50. doi: 10.1007/s10669-021-09827-x
- Agapito, M., R. Chuenpagdee, R. Devillers, J. Gee, A. F. Johnson, G. J. Pierce, and B. Trouillet, editors. 2019. Beyond the basics: Improving information about small-scale fisheries. MARE Publication. Springer, Cham, Switzerland, 377-395 pp.
- Alfaro-Shigueto, J., J. C. Mangel, J. Darquea, M. Donoso, A. Baquero, P. D. Doherty, and B. J. Godley. 2018. Untangling the impacts of nets in the southeastern Pacific: Rapid assessment of marine turtle bycatch to set conservation priorities in small-scale fisheries. Fisheries Research 206:185-192. doi: https://doi.org/10.1016/j.fishres.2018.04.013
- Ayissi, I., G. Hoinsoude, and K. Van Waerebeek. 2014. Rediscovery of Cameroon dolphin, the Gulf of Guinea population of Sousa teuszii (Kükenthal, 1892). ISDN Biodiversity:doi.org/10.1155/2014/819827.
- Bamy, I., K. Van Waerebeek, S. Bah, M. Dia, B. Kaba, N. Keita, and S. Konate. 2010. Species occurrence of cetaceans in Guinea, including humpback whales with southern hemisphere seasonality. Marine Biodiversity Records 3:e48.
- Bamy, I. L., A. Djiba, and K. Van Waerebeek. 2021. Recent survey for delphinids at Tristao Islands, Guinea, reinforces concern for bycatches and marine bushmeat use. Preprints (Posted 5 April 2021):16. doi: doi:10.20944/preprints202104.0094.v1
- Bartholomew, D. C., J. C. Mangel, J. Alfaro-Shigueto, S. Pingo, A. Jimenez, and B. J. Godley. 2018. Remote electronic monitoring as a potential alternative to on-board observers in small-scale fisheries. Biological Conservation 219:35-45. doi: https://doi.org/10.1016/j.biocon.2018.01.003
- Belhabib, D., U. R. Sumaila, and D. Pauly. 2015. Feeding the poor: Contribution of West African fisheries to employment and food security. Ocean & Coastal Management 111:72-81. doi: https://doi.org/10.1016/j.ocecoaman.2015.04.010
- Brashares, J. S., P. Arcese, M. K. Sam, P. B. Coppolillo, A. R. E. Sinclair, and A. Balmford. 2004. Bushmeat hunting, wildlife declines, and fish supply in West Africa. Science 306(5699):1180-1183.
- Brownell Jr, R. L., R. R. Reeves, A. J. Read, B. D. Smith, P. O. Thomas, K. Ralls, M. Amano, P. Berggren, A. M. Chit, T. Collins, R. Currey, M. L. L. Dolar, T. Genov, R. C. Hobbs, D. Kreb, H. Marsh, M. Zhigang, W. F. Perrin, S. Phay, L. Rojas-Bracho, G. E. Ryan, K. E. W. Shelden, E. Slooten, B. L. Taylor, O. Vidal, W. Ding, T. S. Whitty, and J. Y. Wang. 2019. Bycatch in gillnet fisheries threatens Critically Endangered small cetaceans and other aquatic megafauna. Endangered Species Research 40:285-296.
- Cadenat, J. 1956. Un delphinidae encore mal connu de la côte occidentale d'Afrique: *Sotalia teuszii* Kükenthal 1892. Bulletin de l'Institut Français d'Afrique Noire 18:555-566.
- Cardiec, F., S. Bertrand, M. J. Witt, K. Metcalfe, B. J. Godley, C. McClellan, R. Vilela, R. J. Parnell, and F. le Loc'h. 2020. "Too Big To Ignore": A feasibility analysis of detecting fishing events in Gabonese small-scale fisheries. PLOS ONE 15(6):e0234091. doi: 10.1371/journal.pone.0234091
- CCAHD. 2020. Short- and medium-term priority actions to conserve the Atlantic humpback dolphin Sousa teuszii. Report of the Consortium for the Conservation of the Atlantic Humpback Dolphin, https://www.sousateuszii.org/wp-content/uploads/2021/02/CCAHD-Priorities-for-Sousa-teuszii-FINAL.pdf.
- Christensen, V., P. A. Amorim, I. Diallo, T. Diouf, S. Guenette, J. J. Heymans, A. N. Mendy, M. M. Ould-Taleb-Ould-Sidi, M. L. D. Palomares, B. Samb, K. A. Stobberup, J. M. Vakily, M. Vasconcellos, R. Watson, and D. Pauly. 2004. Trends in Fish Biomass off Northwest Africa, 1960-2000, IRD -Institut de recherche pour le développement, Commision Europeenne, Direction Générale de la Recherche, Brussels.

- CMS. 2017a. Adverse Impacts of Anthropogenic Noise on Cetaceans and other Migratory Species. UNEP/CMS/Resolution 12.14 during the 12th Meeting of the CMS Conference of Parties. p 33, Manila, Philippines. Available from https://www.cms.int/en/document/adverse-impactsanthropogenic-noise-cetaceans-and-other-migratory-species-0
- CMS. 2017b. Concerted Action for the Atlantic Humpback Dolphin (*Sousa teuszii*), Convention on Migratory Species, Adopted by the Conference of Parties at its 12th meeting (Manila). Available from https://www.cms.int/en/document/concerted-action-atlantic-humpback-dolphin-sousateuszii
- CMS. 2012. Conserving cetaceans and manatees in the western African region, Convention on Migratory Species, Bonn.
- Collins, T. 2015. Re-assessment of the Conservation Status of the Atlantic Humpback Dolphin, *Sousa teuszii* (Kükenthal, 1892), Using the IUCN Red List Criteria. In: A. J. Thomas and E. C. Barbara, editors, Advances in Marine Biology Volume 72: Humpback dolphins (*Sousa spp.*) current status and conservation: Part I No. Volume 72. Academic Press. p. 47-77.
- Collins, T., G. T. Braulik, and W. Perrin. 2017. *Sousa teuszii*, The IUCN Red List of Threatened Species. e.T20425A50372734. Downloaded on 10 December 2017., http://www.iucnredlist.org/details/20425/0.
- Collins, T., S. Strindberg, R. Mboumba, E. Dilambaka, J. Thonio, C. Mouissou, R. Boukaka, G. K. Saffou, L. Buckland, R. H. Leeney, R. Antunes, and H. Rosenbaum. 2013. Progress on Atlantic humpback dolphin conservation and research efforts in Congo and Gabon. Document presented to the Scientific Committee of the International Whaling Commission SC/65a/SM16 Rev:24.
- Collins, T., K. Van Waerebeek, I. Carvalho, R. Boumba, E. Dilambaka, E. Mouissou, J. Thonio, G. Minton, J. Kema Kema, S. Ndamba, R. Musgrave, S. Ngouessono, and H. Rosenbaum. 2019. An assessment of cetacean bycatches, strandings and other mortalities from Central Africa, including evidence of use by people. Internaitnoal Whaling Commission Nairobi, Kenya.
- Croitoru, L., J. J. Miranda, and M. Sarraf. 2019. The Cost of Coastal Zone Degradation in West Africa: Benin, Cote D'Ivoire, Senegal and Togo, World Bank Group: Environment and Natural Resources, Washington DC. Available from: https://openknowledge.worldbank.org/handle/10986/31428
- Daniels, A., M. Gutiérrez, G. Fanjul, A. Guereña, I. Matheson, and K. Watkins. 2016. Western Africa's Missing Fish: The impact of illegal, unreported and unregulated fishing and under-reporting catches by foreign fleets, Overseas Development Institute, London. Available from: https://odi.org/en/publications/western-africas-missing-fish-the-impacts-of-illegal-unreported-and-unregulated-fishing-and-under-reporting-catches-by-foreign-fleets/
- Debrah, J. S., P. K. Ofori-Danson, and K. Van Waerebeek. 2010. An update on the catch composition and other aspects of cetacean exploitation in Ghana. Document presented to the Scientific Committee of the International Whaling Commission. SC/62/SM10, International Whaling Commission.
- DPN, 2014. Rapport complémentaire relatif au renvoi du dossier d'inscription du delta du Saloum sur la liste du patrimoine mondial de l'UNESCO. 43p
- Erbe, C., S. A. Marley, R. P. Schoeman, J. N. Smith, L. E. Trigg, and C. B. Embling. 2019. The Effects of Ship Noise on Marine Mammals—A Review. Frontiers in Marine Science 6(606)(Review) doi: 10.3389/fmars.2019.00606
- FAO. 2021. Fishing operations. Guidelines to prevent and reduce bycatch of marine mammals in capture fisheries. FAO Technical Guidelines for Responsible Fisheries 1doi: https://doi.org/10.4060/cb2887en
- Forney, K. A., B. L. Southall, E. Slooten, S. Dawson, A. J. Read, R. W. Baird, and R. L. Brownell, Jr. 2017. Nowhere to go: noise impact assessments for marine mammal populations with high site fidelity. Endangered Species Research 32:391-413.
- Fraser, F. C. 1966. Comments on the Delphinoidea. In: K. Norris, editor, Whales, Dolphins and Porpoises. University of California Press, Berkley. p. 7-31.
- Fraser, F. C., and P. E. Purves. 1960. Hearing in cetaceans, evolution of the accessory air sacs and the structure of the outer and middle ears in cetaceans. Bulletin of the British Museum of Natural History 7:1-140.

- Gulland, F., K. Danil, J. Bolton, G. Ylitalo, R. S. Okrucky, F. Rebolledo, C. Alexander-Beloch, R. I. Brownell, S. Mesnick, K. Lefebvre, C. R. Smith, P. O. Thomas, and L. Rojas-Bracho. 2020. Vaquitas (Phocoena sinus) continue to die from bycatch not pollutants. Veterinary Record:vetrec-2020-105949. doi: 10.1136/vr.105949
- Guo, Y., D. Gui, X. Zhang, W. Liu, Q. Xie, X. Yu, and Y. Wu. 2021. Blubber Cortisol-Based Approach to Explore the Endocrine Responses of Indo-Pacific Humpback Dolphins (*Sousa chinensis*) to Diet Shifts and Contaminant Exposure. Environmental Science & Technology doi: 10.1021/acs.est.1c04550
- Herzing, D. L. 2014. Clicks, whistles and pulses: Passive and active signal use in dolphin communication. Acta Astronautica 105(2):534-537.
- Hines, E., L. S. Ponnampalam, C. Junchompoo, C. Peter, L. Vu, T. Huynh, M. Caillat, A. F. Johnson, G. Minton, R. L. Lewison, and G. M. Verutes. 2020. Getting to the bottom of bycatch: a GIS-based toolbox to assess the risk of marine mammal bycatch. Endangered Species Research 42:37-57.
- Ingram, D. J., M. Prideaux, N. Hodgins, H. Frisch-Nwakanma, I. C. Avila, T. Collins, M. Cosentino, L. Keith-Diagne, H. Marsh, M. H. Shirley, K. Van Waerebeek, M. K. Djondo, Y. Fukuda, K. B. J. Glaus, R. W. Jabado, J. W. Lang, C. J. Limpus, S. Luber, C. Manolis, G. J. W. Webb, and L. Porter. 2022. Widespread use of migratory megafauna for aquatic wild meat in the tropics. Frontiers in Marine Science 9doi: https://doi.org/10.3389/fmars.2022.837447
- IWC. 2003. Report of the 54th meeting of the Scientific Committee of the International Whaling Commission - Annex K Small Cetacean Subcommittee. Journal of Cetacean Research and Management
- IWC. 2011a. Annex M: Report of the Sub-Committee on Small Cetaceans. Journal of Cetacean Research and Management 12:272-295.
- IWC. 2011b. Report of the 62nd meeting of the Scientific Committee of the International Whaling Commission - Annex L Small Cetacean Subcommittee. Journal of Cetacean Research and Management
- IWC. 2020. Report of the Scientific Committee of the International Whaling Commission: SC/68B, International Whaling Commission, Cambridge, United Kingdom.
- Jefferson, T. A., and B. E. Curry. 2015. Chapter One Humpback Dolphins: A Brief Introduction to the Genus Sousa. In: A. J. Thomas and E. C. Barbara, editors, Advances in Marine Biology No. Volume 72. Academic Press. p. 1-16.
- Kavanagh, A. S., M. Nykänen, W. Hunt, N. Richardson, and M. J. Jessopp. 2019. Seismic surveys reduce cetacean sightings across a large marine ecosystem. Scientific Reports 9(1):19164. doi: 10.1038/s41598-019-55500-4
- Kükenthal, W. 1892. *Sotalia teuszii* n. sp. ein pflanzenfressender (?) Delphin aus Kamerun. Zoologische Jahrbücher Abteilung für Systematick 6:442-446.
- Leeney, R. H., I. M. Dia, and M. Dia. 2015. Food, pharmacy, friend? Bycatch, direct take and consumption of dolphins in West Africa. Human Ecololgy 43:105-118. doi: DOI 10.1007/s10745-015-9727-3
- Leeney, R. H., C. R. Weir, P. Campredon, A. Regalla, and J. Foster. 2016. Occurrence of Atlantic humpback (*Sousa teuszii*) and bottlenose (*Tursiops truncatus*) dolphins in the coastal waters of Guinea-Bissau, with an updated cetacean species checklist. Journal of the Marine Biological Association of the United Kingdom 96(Special Issue 04):933-941. doi: doi:10.1017/S0025315415000661
- Link, J. S., R. A. Watson, F. Pranovi, and S. Libralato. 2020. Comparative production of fisheries yields and ecosystem overfishing in African Large Marine Ecosystems. Environmental Development 36:100529.
- Liu, M., M. Lin, L. Dong, P. Zhang, and S. Li. 2021. Spatiotemporal variations in fine-scale habitat use of the world's second largest population of humpback dolphins. Journal of Mammalogy doi: 10.1093/jmammal/gyab001
- Maigret, J. (1980). Données nouvelles sur l'écologie du Sousa teuszii (Cetacea, Delphinidae) de la côte Ouest Africaine. Bulletin de l'IFAN, l'IFAN 42A(2), 619-633.

- McGowen, M., K. Murphy, I. Ndong, C. Potter, and L. Keith-Diagne. 2020. The complete mitochondrial genome of the critically endangered Atlantic humpback dolphin, *Sousa teuszii* (Kükenthal, 1892). Mitochondrial DNA Part B 5:257-259. doi: 10.1080/23802359.2019.1700196
- Mendez, M., T. J. Jefferson, S.-O. Kolokotronis, M. Krützen, G. J. Parra, T. Collins, G. Minton, R. Baldwin, P. Berggren, A. Särnblad, O. A. Amir, V. M. Peddemors, L. Karczmarski, A. Guissamulo, B. Smith, D. Sutaria, G. Amato, and H. C. Rosenbaum. 2013. Integrating multiple lines of evidence to better understand the evolutionary divergence of humpback dolphins along their entire distribution range: a new dolphin species in Australian waters? Molecular Ecology:n/a-n/a. doi: 10.1111/mec.12535
- Metcalfe, K., T. Collins, K. E. Abernethy, R. Boumba, J. C. Dengui, R. Miyalou, R. J. Parnell, K. E. Plummer, D. J. Russell, and G. K. Safou. 2016. Addressing Uncertainty in Marine Resource Management; Combining Community Engagement and Tracking Technology to Characterise Human Behaviour. Conservation Letters
- Metcalfe, K., L. White, M. E. Lee, J. M. Fay, G. Abitsi, R. J. Parnell, R. J. Smith, P. D. Agamboue, J. P. Bayet, J. H. Mve Beh, S. Bongo, F. Boussamba, G. De Bruyne, F. Cardiec, E. Chartrain, T. Collins, P. D. Doherty, A. Formia, M. Gately, M. S. Gnandji, I. Ikoubou, J. R. Kema Kema, K. Kombila, P. E. Kongo, J. C. Manfoumbi, S. M. Maxwell, G. H. Mba Asseko, C. M. McClellan, G. Minton, S. O. Ndjimbou, G. Nkoane Ndoutoume, J. N. Bibang Bi Nguema, T. Nkizogho, J. Nzegoue, C. K. Kouerey Oliwina, F. M. Otsagha, D. Savarit, S. K. Pikesley, P. du Plessis, H. Rainey, L. A. D. Kingbell Rockombeny, H. C. Rosenbaum, D. Segan, G.-P. Sounguet, E. J. Stokes, D. Tilley, R. Vilela, W. Viljoen, S. B. Weber, M. J. Witt, and B. J. Godley. 2022. Fulfilling global marine commitments; lessons learned from Gabon. Conservation Letters n/a(n/a):e12872. doi: https://doi.org/10.1111/conl.12872
- Minton, G., A. N. Z. P. Poh, C. Peter, L. Porter, and D. Kreb. 2016. Indo-Pacific Humpback Dolphins in Borneo: A review of Current Knowledge with Emphasis on Sarawak. In: T. A. Jefferson and B. E. Curry, editors, Humpback Dolphins (Sousa spp.): Current Status and Conservation, Part 2: Advances in Marine Biology No. 73. Elsevier. p. pp. 141-156.
- Murphy, C. T., K. Van Waerebeek, and A. O. Jallow. 1997. Cetaceans in Gambian coastal waters. SC/49/SM11, International Whaling Commission.
- Nemba, A. C. M., G. N. Ajonina, A. R. B. Nyom, G. David, and M. T.-T. Eyango. 2020. Operational sustainability and length-weight relationship for the fish species most exploited in Cameroon coast, central Africa. International Journal of Fisheries and Aquatic Studies 8(1):219-235.
- NOAA. 2016. Fish and Fish Product Import Provisions of the Marine Mammal Protection Act; Final Rule Federal Register Vol. 81, No. 157 No. Docket No. 0907301201–6406–03. p 1-31, United States of America.
- Notarbartolo di Sciara, G., E. Politi, and A. Bayed. 1998. A winter cetacean survey off southern Morocco, with a special emphasis on right whales, International Whaling Commission.
- Obienu, J. A. 2018. Assessment of dolphin bycatch in Artisanal drift gillnet fisheries off the Niger Delta, Nigeria. Final project under the United Nations University Fisheries Training Programme, Iceland.
- Obienu, J. A., and L. O. Cukwu. 2020. Seasonal Abundance and Species Composition of Cetacean Caught as By-Catch by Artisanal Driftnet Off the Niger Delta Nigeria. Examines in Marine Biology & Oceanography 3doi: DOI: 10.31031/EIMBO.2020.03.000566
- Ofori-Danson, P. K., K. Van Waerebeek, and S. Debrah. 2003. A survey for the conservation of dolphins in Ghanaian coastal waters. Journal of the Ghana Science Association 5:45-54.
- Parsons, E. C. M. 2004. The Potential Impacts of Pollution on Humpback Dolphins, with a Case Study on the Hong Kong Population. Aquatic Mammals 30:18-37. doi: 10.1578/AM.30.1.2004.18
- PWC. 2018. Strengthening Africa's gateways to trade. In: P. W. Cooper (ed.), South Africa.
- Reeves, R. R., T. Collins, T. Jefferson, L. Karkzmarski, K. Laidre, G. O'corry-Crowe, L. Rojas-Bracho, E. Secchi, E. Slooten, B. D. Smith, J. Y. Wang, and K. Zhou. 2012. Sousa teuszii. In: IUCN (ed.) IUCN Red List of Threatened Species No. Version 2012.2
- Rojas-Bracho, L., F. M. D. Gulland, C. R. Smith, B. Taylor, R. S. Wells, P. O. Thomas, B. Bauer, M. P. Heide-Jørgensen, J. Teilmann, R. Dietz, J. D. Balle, M. V. Jensen, M. H. S. Sinding, A. Jaramillo-Legorreta, G. Abel, A. J. Read, A. J. Westgate, K. Colegrove, F. Gomez, K. Martz, R. Rebolledo, S. Ridgway, T. Rowles, C. E. van Elk, J. Boehm, G. Cardenas-Hinojosa, R. Constandse, E. Nieto-

Garcia, W. Phillips, D. Sabio, R. Sanchez, J. Sweeney, F. Townsend, J. Vivanco, J. C. Vivanco, and S. Walker. 2019. A field effort to capture critically endangered vaquitas Phocoena sinus for protection from entanglement in illegal gillnets. Endangered Species Research 38:11-27.

- Segniagbeto, G., and K. Van Waerebeek. 2010. A note on the occurrence and status of cetaceans in Togo. Document presented to the Scientific Committee of the International Whaling Commission. SC/62/SM11, International Whaling Commission.
- Segniagbeto, G. H., K. Van Waerebeek, J. E. Bowessidjaou, K. Ketoh, T. K. Kpatcha, K. Okoumassou, and K. Ahoedo. 2014. Annotated checklist and fisheries interactions of cetaceans in Togo, with evidence of Antarctic minke whale in the Gulf of Guinea. Integrative Zoology 9(1):1-13. doi: 10.1111/1749-4877.12011
- Taylor, B. L., G. Abel, P. Miller, F. Gomez, L. von Fersen, D. P. DeMaster, R. R. Reeves, L. Rojas-Bracho, D. Wang, and F. Cipriano. 2020. *Ex situ* options for cetacean conservation: December 2018 workshop, Nuremberg, Germany. Occasional Paper of the IUCN Species Survival Commission No. 66. Gland, Switzerland. https://doi.org/10.2305/IUCN.CH.2020.SSC-OP.66.en
- Taylor, B. L., S. J. Chivers, J. Larese, and W. F. Perrin. 2007. Generation length and percent mature estimates for IUCN assessments of cetaceans, Administrative Report LJ-07-01. National Marine Fisheries Service, Southwest Fisheries Science Center. 24p.
- Thiao, D., A. Mbaye, M. Dème, and H. D. Diadhiou. 2017. Focusing on monofilament nets while overlooking the priorities of artisanal fisheries governance in Senegal. African Journal of Marine Science 39(3):339-348. doi: 10.2989/1814232X.2017.1377634
- Turvey, S. T., R. L. Pitman, B. L. Taylor, J. Barlow, T. Akamatsu, L. A. Barrett, X. Zhao, R. R. Reeves,
 B. S. Stewart, K. Wang, Z. Wei, X. S. Zhang, L. T. Pusser, M. Richlen, J. R. Brandon, and D. Wang. 2007. First human-caused extinction of a cetacean species? Biology Letters 3:537-540.
- Uwagbae, M., and K. Van Waerebeek. 2010. Initial evidence of dolphin takes in the Niger Delta region and a review of Nigerian cetaceans. Document presented to the Scientific Committee of the International Whaling Commission. SC/62/SM1, International Whaling Commission.
- Van Bressem, M.-F., J. A. Raga, G. Di Guardo, P. D. Jepson, P. J. Duigan, U. Siebert, T. Barrett, M. C. de Oliveira Santos, C. A. Moreno, S. Siciliano, A. Aguilar, and K. Van Waerebeek. 2009. Emerging infectious diseases in cetaceans worldwide and the possible role of environmental stressors. Diseases of Aquatic Organisms 86:143–157.
- Van Waerebeek, K., L. Barnett, A. Camara, A. Cham, M. Diallo, A. Djiba, A. Jallow, E. Ndiave, A. O. Ould-Bilal, and I. L. Bamy. 2003a. Conservation of cetaceans in the Gambia and Senegal, 1999-2001, and status of the Atlantic humpback dolphin, UNEP/CMS. Bonn, Germany.
- Van Waerebeek, K., L. Barnett, A. Camara, A. Cham, M. Diallo, A. Djiba, A. Jallow, E. Ndiave, A. O. Ould-Bilal, and I. L. Bamy. 2003b. Conservation of cetaceans in the Gambia and Senegal, 1999-2001, and status of the Atlantic humpback dolphin. WAFCET 2 Report.
- Van Waerebeek, K., L. Barnett, A. Camara, A. Cham, M. Diallo, A. Djiba, A. Jallow, E. Ndiaye, A. Samba Ould Bilal, and I. Bamy. 2004. Distribution, status, and biology of the Atlantic humpback dolphin, Sousa teuszii (Kükenthal, 1892). Aquatic Mammals 30(1):56-83.
- Van Waerebeek, K., E. Ndiaye, A. Djiba, D. Mamadou, P. Murphy, A. Jallow, A. Camara, P. Ndiaye, and P. Tous. 2003c. A Survey of the Conservation Status of Cetaceans in Senegal, the Gambia and Guinea-Bissau ,WAFCET -I Report, UNEP/CMS. Bonn, Germany.
- Van Waerebeek, K., M. Uwagbae, G. H. Segniagbeto, I. L. Bamy, and I. Ayissi. 2017. New records of Atlantic humpback dolphin in Guinea, Nigeria, Cameroon and Togo underscore fisheries pressure and generalised marine bushmeat demand. Revue d'Ecologie (Terre et Vie) 72:192-205.
- Weilgart, L. 2017. Din of the Deep: Noise in the Ocean and Its Impacts on Cetaceans. In: A. Butterworth, editor, Marine Mammal Welfare: Human Induced Change in the Marine Environment and its Impacts on Marine Mammal Welfare. Springer International Publishing, Cham. p. 111-124.
- Weir, C. 2009. Distribution, behaviour and photo-identification of Atlantic humpback dolphins *Sousa teuszii* off Flamingos, Angola. African Journal of Marine Science 31(3):319-331.
- Weir, C. R. 2015. Photo-identification and habitat use of Atlantic humpback dolphins Sousa teuszii around the Río Nuñez Estuary in Guinea, West Africa. African Journal of Marine Science 37:325-334. doi: https://doi.org/10.2989/1814232X.2015.1069757

- Weir, C. R. 2016. Atlantic humpback dolphins Sousa teuszii in the Saloum Delta (Senegal): distribution, relative abundance and photo-identification. African Journal of Marine Science 38(3):385-394. doi: 10.2989/1814232X.2016.1216893
- Weir, C. R., and T. Collins. 2015. A Review of the Geographical Distribution and Habitat of the Atlantic Humpback Dolphin (*Sousa teuszii*). In: T. A. Jefferson and B. C. Curry, editors, Advances in Marine Biology Volume 72: Humpback dolphins (*Sousa spp.*) current status and conservation: Part I. Advances in Marine Biology No. Volume 72. Academic Press. p. 79-117.
- Weir, C. R., and T. Collins. 2020. Potential short- and medium-term targets for the conservation of *Sousa teuszii*, Consortium for the Conservation of the Atlantic Humpback Dolphin, Unpublished report.
- Weir, C. R., G. Minton, and T. J. Q. Collins. 2021. Conservation of Africa's Most Imperiled Cetacean, the Atlantic Humpback Dolphin (*Sousa teuszii*), The Encyclopedia of Conservation: Reference Module in Earth Systems and Environmental Sciences. Elsevier. p. 1-12.
- Weir, C. R., K. Van Waerebeek, T. A. Jefferson, and T. Collins. 2011. West Africa's Atlantic humpback dolphin (*Sousa teuszii*): endemic, enigmatic and soon Endangered? African Zoology 46(1):1-17. doi: 10.1080/15627020.2011.11407473
- Wells, R. S., V. Tornero, A. Borrell, A. Aguilar, T. K. Rowles, H. L. Rhinehart, S. Hofmann, W. M. Jarman, A. A. Hohn, and J. C. Sweeney. 2005. Integrating life-history and reproductive success data to examine potential relationships with organochlorine compounds for bottlenose dolphins (Tursiops truncatus) in Sarasota Bay, Florida. Science of the Total Environment 349:106-119. doi: https://doi.org/10.1016/j.scitotenv.2005.01.010
- Zwart and Weir, C. (2014) First record of *Sousa teuszii* in Benin (Gulf of Guinea: Africa). Marine Biodiversity Records 7.

ANNEX 1

DETAILED RECOMMENDED ACTIONS

The majority of these recommended actions draw from previous threat assessments e.g. ^{1,2}, especially those most recently compiled through a systematic assessment of short- and medium-term priority actions undertaken by the Consortium for the Conservation of the Atlantic Humpback Dolphin in 2020 ³. This analysis was based on a thorough review of past studies and literature and the status of current knowledge and conservation efforts in the region. The activities are listed here under three main categories corresponding to actions to address: 1) knowledge gaps, 2) resource gaps, and 3) capacity gaps. Note that in many instances, if designed carefully, one activity can address several gaps at the same time.

1. Actions to address knowledge gaps

- **1.1 Boat-based surveys in the Senegal-Gambia region** to document distribution and relative abundance, focusing on the expansion of photo-identification catalogues for mark-recapture analysis and mapping individual movements/ranges. These surveys should be conducted in a systematic effort-related manner that facilitates mapping of relative abundance (e.g. encounter rates per unit of sampling effort) between different habitats, seasons and years. Knowledge gained form these surveys will build on that of previous surveys e.g. ^{4,5}. Surveys should include local scientists to promote capacity building, as well as environmental sampling to support habitat modelling. Surveys encompassing these methods commenced in the Saloum Delta of Senegal in July 2021 and included a Gambian partner who is currently fund-raising to be able to conduct surveys in Gambian waters.
- **1.2 Extend field surveys to other range states where populations are known to persist**, also with a focus on documenting distribution, relative abundance, and starting/expanding photo-identification catalogues. Guinea and Guinea-Bissau were ranked as two of the highest priority locations for future survey work following Senegal and The Gambia. Dedicated boat surveys to include photo-identification have commenced in the Tristao Islands in Guinea in April 2022. This area, close to the border with Guinea-Bissau, will build on previous surveys e.g. ^{6,7}. Mauritania, The Gambia, Nigeria, Cameroon, Gabon and the Republic of Congo are sites where the species is known to occur and would be of interest for more detailed field surveys. However, it was emphasised that at this stage *all potential and confirmed range states require dedicated vessel surveys* in shallow-water coastal habitats to determine whether *S. teuszii* are present, and if so, in what kinds of numbers.
- Design and initiate Local Ecological Knowledge (LEK) interview surveys 1.3 throughout the S. teuszii range to assess current distribution (presence/absence and possibly relative abundance) and characterise fisheries and threats (e.g. bycatch, hunting) to the S. teuszii. Multiple knowledge gaps related to distribution, relative abundance and threats can potentially be addressed using a single, carefully designed interview. Building on previous interview survey work conducted at fish landing sites throughout West Africa ^{7,8} e.g. ⁹, new surveys are recommended to take place in several phases, starting with identifying the questions that need to be answered and drafting the questionnaire, a pilot study to test the questionnaire in at least two locations, at least one where S. teuszii are relatively well known and fairly common and another where information is lacking. Following the pilot study, the questionnaire would be refined and extended using the same methodology to as many range states as possible, keeping in mind the geographic priorities identified. Interview surveys will feature in a CCAHD project in Guinea commencing in 2022, and a separate CCAHD project will fund the development of a standard questionnaire to be trialled and implemented in Congo, Gabon, Cameroon, Senegal, Gambia and Liberia).

- **1.4** Generate an inventory of current and planned coastal development projects in *S. teuszii* range countries and their potential impact on the species. A first phase of the inventory could involve a questionnaire the CCAHD network of range-state partners and use CMS, IUCN and IWC contacts to identify appropriate government contacts. A funded consultancy might yield a higher quality inventory more quickly. Ideally data on current and planned developments would be stored in a central online database accessible by CCAHD members. Analysis of potential impacts should include explicit consideration of the progressive loss of *S. teuszii* habitats to coastal development, the role that lenders play in this loss, and the inadequacy of current EIA standards.
- **1.5** Collection of *S. teuszii* tissue samples for genetic analysis: Collection of genetic samples will necessitate coordination and capacity building for scientists in range states, who should also be trained in analyses whenever appropriate and possible. Wherever possible, genetics labs in range state countries should be involved in analyses to help build local capacity and ownership. Analyses conducted on new samples, as well as the few existing samples available from museum collections and other sources can be used to clarify the taxonomic status of *S. teuszii* within the genus of *Sousa* and to generate mitochondrial genomes for all currently available *S. teuszii* samples, while collection of new samples will help to clarify potential relationships and/or the degrees of isolation of sampled populations.
- **1.6 Conduct passive acoustic studies** that deploy F-PODs and SoundTraps in (potential) *S. teuszii* habitat. Passive acoustic methods have proven effective for documenting and monitoring the distribution of other threatened small cetacean populations over time, with particular success for Critically Endangered vaquita (*Phocoena sinus*) in the Upper Gulf of California ¹⁰ and Endangered Baltic harbour porpoises (*P. phocoena*)¹¹. Under the right conditions, this method can be used to collect data continuously over a wide geographical range and over extended periods of time. Methods deployed should also focus on employing/training community members and/or park rangers to **conduct concurrent visual observations** to facilitate distinction of *S. teuszii* vocalisations from other species, and to understand how often/likely they are to be vocalising when present. Alternatively, mobile acoustic studies could involve deployments of F-PODs and SoundTraps from a vessel with both bottlenose dolphins and *S. teuszii* in at least one site where both species are known to occur for example, Angola, Congo, Gabon and Guinea-Bissau.
- **1.7** Conduct a bycatch rapid assessment in the Conkouati-Douli National Park, Congo and the rest of the Congolese coastline using data available from past cetacean and fisheries work. The Republic of Congo was identified as one of the countries where a rapid bycatch assessment following methods such as those used by Hines et al. ¹² might be most effective, based on the research already conducted on coastal artisanal fisheries ¹³, and the confirmed presence of *S. teuszii* in the areas where these fisheries operate ¹⁴. However, similar assessments could and should be conducted in other areas where data is available on both fisheries effort and *S. teuszii* distribution, and where such data is not yet available, boat-based surveys and interview surveys should be conducted to collect the data needed to accurately assess bycatch risk.
- **1.8 Conduct trials with fishing communities** on the effectiveness of alternatives to gillnets and/or other means to reduce bycatch without reducing target catch (e.g. traps, handlining, pole and rod, time area closures). Gillnets are thought to responsible for the decline of a number of threatened coastal cetacean species and populations ¹⁵. More selective gears may yield equivalent target catch in better condition, but trials are required to determine their effectiveness in each site where they are promoted ^{16,17}

2. Actions to address resource gaps

2.1 Design awareness raising materials for coastal communities as well as government and industry stakeholders: While funding from the IUCN Species Survival Commission allowed the CCAHD to design a map-based infographic and standard power-point presentations for use with government and industry stakeholders (Figure 6), there is an urgent need for a wider range of materials that can be used with multiple categories of stakeholders to raise awareness of *S. teuszii* and the threats they face. Materials should include resources for schools and children, as well as posters and social media resources to encourage coastal communities/fishers to report sightings, strandings and bycatch. Materials should also be designed in a manner that they can easily be translated into local languages as well as English, French and Portuguese. In each case, range country partners should help to evaluate the communication channels and tools that would be most effectively reach each target audience in each relevant range state.



Figure 6: Infographic developed to help inform government and industry stakeholders about the conservation status and needs of Atlantic humpback dolphins. This infographic is available in English, French and Portuguese, and can be downloaded from the CCAHD website: <u>https://www.sousateuszii.org/resources/</u>

- **2.2 Develop manuals and support materials for data collectors** including species identification guides, fact sheets, tiered stranding response guidance, tiered protocols for sample collection from live strandings and bycaught or stranded carcasses, sighting reporting forms etc. The manuals and support materials should be illustrated and presented as simply and clearly as possible. They should also be available in at least the three most prominent languages for *S. teuszii* range states: English, French and Portuguese (and ideally Spanish).
- 2.3 Assemble and distribute stranding response/sampling kits to stranding networks as they are being formed. Lack of equipment for the collection and storage of samples is currently a hindrance to the collection of samples from dead animals, and is needed

alongside sampling protocols and training. Stranding response kits in sturdy toolboxes, including tape measures, knives, scalpels, gloves, sample vials, ethanol, tweezers, cleaning supplies, etc. should be made available to a network of trained stranding responders in as many *S. teuszii* range countries as possible, bearing in mind that training for basic sample collection need not be overly complicated (see section on capacity building below).

2.4 Produce best practice guidelines for the evaluation of coastal development projects that include: 1) an overview of the potential impacts of coastal development activities on *S. teuszii*; 2) the minimum requirements for the collection and analysis of baseline data that should be available for Environmental Impact Assessments; and 3) information on how potential impacts can be mitigated. These best practice guidelines could help to guide government agencies responsible for evaluating and approving coastal development projects, and could also encourage industries, particularly those with international 'green credentials' to better incorporate *S. teuszii* conservation needs into their planning.

3. Actions to address capacity gaps

- **3.1 Promote regional collaboration and exchange through networking** across borders, and between different categories of relevant stakeholders. Implementation of almost all of the other actions recommended in this Action Plan will be made much more effective if the results of each activity can be shared, amplified, and where appropriate, replicated throughout the *S. teuszii* range. A shared platform for collaboration can offer a means to disseminate information and resources. The CCAHD has attempted to create such a platform through its <u>website</u>, email group, and collaborative projects. However, this consortium could be expanded and/or complemented by sub-groups focusing on smaller regions within the *S. teuszii* range, specific stakeholder groups, and/or additional themes to complement existing <u>working groups</u>. Furthermore, face-to-face meetings between members of the consortium (or sub-groups thereof) would allow the forging of stronger working relationships and more effective collaboration.
- **3.2 Conduct community-based workshops** to promote awareness of the species and its conservation needs, and the role of community members in reporting dolphins and mitigating threats. Numerous studies have demonstrated the value and importance of involving local communities, particularly fishers, in data collection and conservation efforts e.g. ^{18,19}. These workshops should include use of the resources mentioned above. These workshops should be held after LEK interviews, in order not to influence interview results, but can also serve as the first step to forming effective reporting networks. *S. teuszii* and/or conservation-themed T-shirts, caps, re-usable cloth bags, notebooks, and similar (environmentally and ethically responsibly produced) products could potentially be used as incentives for participation in workshop activities, interviews and/or reporting networks, as these items are highly appreciated in many communities in the region.
- **3.3 Maintain a trilingual** *S. teuszii* focused website to serve as a centralized resource where information and resources (such as identification guides and sampling protocols) can be downloaded by a broad range of stakeholders, including local communities, schools, governments, NGOs and industries. The CCAHD website (<u>https://www.sousateuszii.org/</u>) developed in 2021 could serve as a resource to reinforce the CMS Concerted Action Plan.
- **3.4** In-person and virtual engagements with policy makers by range-state partners with, where appropriate, support from international organisations and partners to raise awareness of *S. teuszii* conservation status and threats, and provide advice on how best to mitigate the potential threats. This will rely heavily on range state partners, and the development of appropriate communication tools translated into the appropriate language and including relevant detail for the country in question. Three of these types

of engagements were hosted in Gabon, Cameroon and Senegal in 2021 using funding provided form the IUCN SSC EDGE grants (see https://www.sousateuszii.org/projects/government-stakeholder-engagement-meetingsin-sousa-teuszii-range-countries/ for more details). However, there is an urgent need to expand these engagements to other *S. teuszii* range countries and to follow up on the three meetings that were held to include more stakeholders and explore concrete management and mitigation plans.

- **3.5** Offer training for park rangers and fisheries agencies, and leaders of fishing communities: These actors are regularly in coastal settings with opportunities to report and collect data. Although there are few designated marine protected areas (MPAs) within the *S. teuszii* range, several countries without any MPAs do have coastal protected areas (See Figure 5). Park rangers in these coastal areas, fisheries officers responsible for monitoring ports and harbours and fish landing sites, and respected local leaders in fishing communities will be well placed to document *S. teuszii* sightings, strandings or incidents of bycatch.
- **3.6 Create national stranding and reporting networks**, including training of coordinators/focal points. Opportunistic sightings reported by members of the public as well as strandings and bycatch records can provide a valuable indication of the presence of *S. teuszii* and may yield insight into previously undocumented locations and/or highlight potential bycatch or other threat hotspots where conservation interventions are urgently required. Cameroon and Senegal, for example, already have effective reporting networks in place that were initially driven by manatee and sea turtle conservation work, but now include greater focus on cetaceans. In other countries, more support may be needed to identify focal points and ensure they have the tools and support they need to elicit, collate, and effectively archive records. Incentives can be offered to community reporting focal points -such as phone credit, T-shirts, caps, colouring books for children, etc.
- **3.7** Identify and support individual scientists, academic institutions and laboratories that can advance cetacean research in *S. teuszii* range states. It is essential that local capacity is developed for long-term cetacean research and monitoring activities, and that local scientists (e.g. from NGOs, governmental agencies, or universities) receive as much support as possible from more experienced colleagues from both within and outside the region. Support can be provided through buddy/mentor systems, similar to that set up for manatee researchers in the region in from 2008 onward, and is also in place through the Conservation and Research of West African Aquatic Mammals (COREWAM) network e.g. ²⁰. Marine mammal science at universities in the region could be supported by the offering of guest lectures (in person or virtual) by CCAHD members. This has been happening in Senegal, where a CCAHD scientist has been lecturing at the Université Cheikh Anta Diop since 2018.
- **3.8** Organisation of regional hands-on training workshops to include field techniques like distribution surveys, photo-identification, stranding response, sample collection from carcasses etc. Although all fieldwork organised under the auspices of the CCAHD and its partners should include local scientists and local capacity building as an aim, a regional hands-on training workshop, held in a location where *S. teuszii* were almost certain to be encountered, could be a highly effective means of giving scientists from throughout the region practical experience of boat-based fieldwork (including photo-identification, habitat parameter sampling, acoustic deployments, etc), interviewing techniques, and/or stranding response and carcass sampling.
- **3.9 Provide support to range countries** to strengthen legal and policy regimes in where current mechanisms are insufficient to provide adequate protections for the AHD, and/or provide support to countries where current legal mechanism should be sufficient, but are not being implemented or enforced to provide needed protections. Measures to be designed, implemented and/or enforced could include prohibitions against the take of

AHDs, creation of no-take areas for fisheries, time-area closures for fisheries and/or gear restrictions as well as more stringent requirements for environmental impact assessments and mitigation measures in relation to coastal development or extractive activities that could impact *S. teuszii* habitat. This action could also include the design of sustainable funding mechanism using penalties or fines levied from infractions to support conservation measures.

4 Longer term activities

In addition to the short- to medium-term priorities listed above, the CCAHD has also identified some longer-term priorities for funding and action. The recommended longer-term activities include:

- **4.1 Biopsy sampling** of *S. teuszii*: Biopsy sampling during field surveys could provide samples for genetic analysis, as well as other analyses into contaminant loads (through blubber analysis) and diet (through stable isotope analyses). Genetic samples can provide insight into the sex of identified individuals as well as kinship/relationships between sampled animals. Biopsying is considered an 'invasive' technique and *is not recommended without detailed consideration of animal welfare*, including some considerations more specific to *S. teuszii* than to many other delphinids (for example, their Critically Endangered status and the sensitivity of the species to disturbance). Consequently, a risk assessment and adoption of best practice protocols would be necessary and follow-up studies would be recommended to ensure that biopsied individuals do not suffer any negative effects. Additionally, permitting for biopsy campaigns may be complicated and time consuming in *S. teuszii* range states. It is considered prudent to collect more baseline data on the populations to be sampled through non-invasive techniques before embarking on biopsy sampling.
- **4.2 Implementation of trials for alternative fishing gears and practices in Conkouati-Douli National Park, Congo.** Following the planned stakeholder re-engagement and recommended rapid bycatch risk assessment (for which partial funding is already available), the IWC BMI Expert Panel could collaborate with local partners to conduct controlled trials of gear and practices to reduce bycatch. These will be evaluated, and if successful, considered for replication in other locations in the *S. teuszii* range. Trials to reduce bycatch should also include identification of sustainable financing mechanisms and market-based incentive schemes that reduce reliance on one-off grants and external sources of funding.
- **4.3 Work with Government stakeholders to design, implement and sustain marine protected areas or other management measures** that can eliminate or significantly reduce threats in *S. teuszii* core habitats. Eliminating or reducing threats is, of course, the ultimate goal of all of the above actions. Although MPAs are perceived as one of the most effective ways to safeguard dolphin habitat and eliminate threats, without effective management and enforcement, the designation of an MPA on paper can be less effective than other more targeted management measures that eliminate or reduce specific threats. However, management measures that are well-designed, with government buyin and sustained funding for surveillance, enforcement and scientific monitoring, can be effective at reducing threats and protecting species.

ANNEX 2

OVERVIEW OF RELEVANT NATIONAL LEGISLATION BY COUNTRY

Available <u>Here</u>

(kept separate to allow updates as and when required).

ANNEX 3

LIST OF STAKEHOLDERS ENGAGED IN SOUSA TEUSZII RESEARCH OR CONSERVATION IN RELEVANT RANGE COUNTRIES

Available <u>Here</u>

(kept separate to allow updates as and when required).